

## 12 February 2020

ASX Market Announcements Level 6, Exchange Centre 20 Bridge Street Sydney NSW 2000

# NEW SCOPING STUDY OF PHASE 1 TRÊS ESTRADAS PHOSPHATE PROJECT CONFIRMS EXCELLENT ECONOMICS

**Sydney, Australia,** - Aguia Resources Limited ABN 94 128 256 888 (ASX:AGR) (**Aguia** or the **Company**) has today released the attached announcement. Please see overleaf.

Project Highlights:						
Post-Tax NPV @8% Discount Rate	A\$69.3 million					
IRR	51% post-tax					
Production rate	300,000 tons of ROM after 3 years of ramp up					
Life of Mine (LOM)	18 years					
САРЕХ	A\$9.72 million and A\$10.57 million with contingency					
ОРЕХ	A\$11.87/tonne of DANF					
EBITDA (Average for Years 1 to 18)	Phase 1 (Saprolite): A\$14.8 million/year					
Strip Ratio (average LOM – Phase I)	0.49 (tonnes waste to tonnes phosphate)					
Run of Mine (ROM)	5.1 million tonnes					
Pay back	3.3 years					

Aguia Resources Limited (ASX:AGR) ("Aguia or 'the Company') is pleased to report the completion of the independent Scoping Study (the "Study") for its Três Estradas Phosphate Project with the study confirming the project's excellent economics, very low Capital Expenditure (CAPEX) and fast pay-back.

The Scoping Study is based on the environmentally friendly Direct Application Natural Fertilizer (DANF) production process, highlighting the positive economics of the project and the simple low cost mining and processing required to support the production during the its first phase.

The Study was conducted by independent consulting firm GE21 Consultoria Mineral Ltda (GE21) in Brazil and includes pit optimization and design, mine scheduling, capital expenditure (CAPEX), operational expenditure (OPEX) estimates and an economic analysis based on a Mineral Resource of 5.1Mt at 8.79%  $P_2O_5$ , which represents the oxidized portion (Saprolite) of the Três Estradas Phosphate Deposit

## **Highlights**

- Open pit operation with very low strip ratio of 0.49:1 for an 18-year life of mine operation in Phase 1
- Phase 1 will focus on the mining of the high-grade oxidized ore to produce a Direct Application Natural Fertilizer (DANF)
- Initial Capital expenditure of A\$9.72 million and NPV@8% Discount Rate of A\$69.3 million
- Extremely simple dry processing including only crushing and milling
- Low operating costs of A\$11.87/t DANF, incl. A\$2.32/t mined, A\$4.81/t processed and A\$3.34/t for selling costs and general and administrative expenses (SG&A)
- No tailings disposal or use of water resources in the processing greatly reduced project footprint and very environmentally friendly
- Considerable interest from a range of debt financiers to fund initial CAPEX

## **Management Commentary**

Managing director Dr. Fernando Tallarico said: "The results from this Scoping Study clearly reflect the superior project economics from firstly mining Três Estradas' high-grade oxidized ore to deliver a Direct Application Natural Fertilizer to local buyers. Our local team in Brazil has been very busy re-engineering this project to minimize upfront capex and deliver cash flow much quicker than first envisaged."

"As well, we have delivered a much simpler and environmentally friendly project that has a faster timeline to first concentrate being produced. The team are to be commended for their efforts and insights."

"The interest we have received from financiers in Brazil and international markets has been considerable. Potential funders include local and international banks, private equity, equipment financiers and other dedicated agribusiness funders. They are attracted to our phased approach to developing Três Estradas, its potential scale, its status as the only local phosphate mining operation in Southern Brazil, and now its environmentally-friendly credentials. These discussions are advancing most favourably."

"We look forward to updating shareholders with a more detailed outline of milestones so we meet our previously stated target of first production in H1/2022."

## **Background**

The Três Estradas Phosphate Project is located 320km southwest of Porto Alegre, the capital city of Rio Grande do Sul State in southern Brazil, in a major farming region which imports 100% of its phosphate. The project consists of three granted exploration licenses covering a total area of 2,075.34 hectares.

In September 2017, The Company released an updated JORC/43-101 compliant Mineral Resource statement for Três Estradas, audited by Millcreek Mining Group, with 36Mt Measured Mineral Resources at 4.01%  $P_2O_5$ , 47Mt Indicated Mineral Resources with an average grade of 4.18%  $P_2O_5$  and 21.8Mt Inferred Mineral Resources with an average grade of 3.67%  $P_2O_5$  using a minimum cut-off grade of 3.0%  $P_2O_5$ . There is any material change in the resources between September 2017 and the current date.

In March 2018 Aguia announced the completion of a Bankable Feasibility Study (BFS) for Três Estradas Phosphate Deposit, which was prepared by Millcreek Mining Group from Utah, USA, and considered a phased approach to the project.

- **Phase 1 (Saprolite)** Year 1 to 3.5: Open pit mining of 1.3 Mtpy (run-of-mine, or ROM) of saprolitic ore, to the processing plant, which will produce an average of 300ktpy of phosphate concentrate
- Phase 2 (Carbonatite) Year 3.6 to 16: Mining an average of 3.3Mtpy (ROM) of Carbonatite ore, with expansion of the processing plant to produce 300,000tpy of phosphate concentrate and 2.8 Mtpy of agricultural limestone (aglime). 1 Mtpy of aglime will be sold, the remainder stored in a Tailings Dam
- **Phase 3 (Aglime)** Year 17 to 36: Following mining operations, recovery of 1 Mtpy of the remaining agricultural limestone (Aglime) from the tailings Dam.

In October 15th, 2019, the Environmental and Social Impact Assessment (EIA/RIMA) was approved with the Preliminary License (LP) granting by the State Government Environmental Agency (FEPAM).

Most recently the Company commenced studies aiming to produce a DANF in Phase 1 (Saprolite) instead of the production of phosphate concentrate. The DANF production is attractive given the high natural  $P_2O_5$  grade in the saprolite (8.78%  $P_2O_5$  in average) with initial CAPEX much lower than the previously planned larger-scale processing facility that was proposed. In addition to the phosphate, which is an essential macronutrient in a crops nutrition, the saprolite also contains important concentrations of the macronutrients CaO and MgO in orders of 15.8% and 5.2% in average, respectively, and micronutrients as MnO (0.8% in average) and Co, Cu, Mn, Mo and Zn (<100 pmm).

In December 2019, the well-known independent Brazilian consulting firm GE21 was engaged by Aguia Resources to develop a Scoping Study on the Três Estradas Phosphate Deposit with a focus on the DANF production in Phase 1 of the project.

## **Phase 1 Economics**

The financial model in the GE21 Study indicates a post-tax IRR of 51% with NPV of A\$69.3 million using an 8% discount rate. The financial model is based on the following assumptions:

- The Scoping Study assumes a long-term DANF price of A\$72/tonne and BRL/AUD foreign exchange of 2.85.
- The Três Estradas Project Phase 1 will have a life of mine of 18 years that will require an initial capital expenditure of A\$9.72 million (A\$10.57 million including contingency):

The costs for the project include the initial capital cost (Initial CAPEX) and the operational cost (OPEX). All costs are expressed in Australian Dollars and an exchange rate used is AUD \$1.00 = R\$2.85.

Phase 1 (Saprolite) Item (million AUD) Mine Equipment (year 3) 1.26 Infrastructure (buildings, security, facilities, power) 3.89 **Processing Plant** 1.88 **Environmental and permits** 0.26 Others 2.43 0.85 Contingency **Total** 10.57

**Table 1 - CAPEX Summary** 

• The simple process with a crushing and milling circuit results in a low operational cost of A\$11.87/tonne of DANF produced in Phase 1.

**Table 2 - Financial Results Summary** 

Financial Analysis	Post-Tax
NPV at 5%	AUD 92.7 million
NPV at 8%	AUD 69.3 million
NPV at 10%	AUD 58.6 million
IRR	51%
Total Cash Flow	AUD 152.7 million
Payback	3.3 years
EBITDA Average for Years 1 to 18 (Phase 1 - Saprolite)	AUD 14.8 million

## **Mining and Processing**

The Phase 1 updated mining plan forecasts a total of 5.1 million tonnes of ROM mined at a strip ratio of 0.49 (waste to phosphate, in tonnes). The project includes an open-pit, truck and shovel operation, over a life of mine (LOM) of 18 years.

The Phase 1 (Saprolite) intends to take advantage of the high head-grade, low strip-ratio, and relatively low processing costs to produce a high-margin DANF (~A\$60t) through a simple crushing-milling processing plant, which will produce an average of 269 ktpy of product.

The DANF production should optimize the mining and processing of the phosphate resources from the saprolite, when compared to the previous plan of phosphate concentrate production. From a total of 5.10 Mt of ROM, approximately 4.85 Mt of final DANF product should be generated, representing an increase around 400% in the production and extending the mine life for Phase 1 from 3.5 to 18 years, which represents additional 15.5 years of operation, an increase of approximately 414%.

With a planned nameplate capacity of 370,000 tpy of DANF product, the average annual feed to the processing plant, after the ramp up in the first three years, will be 317 thousand tonnes of ROM in Phase 1. This will result in a life of mine production of a total 4.9 million tonnes of DANF, averaging about 269,000 tons of DANF product annually over 18 years. The relatively steeply dipping and confined nature of the deposit, as well as the drive to optimize project economics through early development of the saprolite, provides the mining operation with a very low strip ratio in the first year, and approximately constant from years 2 to 15.



Figure 1 – Chart of Phase 1 mining schedule

## **Environmental Improvements**

The new approach for Phase 1 of the Project, considering the DANF production instead of the phosphate concentrate, will allow a reduction of approximately 77% in the environmental footprint of the project, decreasing the directly affected area from 412 ha in the previous Phase 1 plan to 93 ha in the current DANF approach. In addition, the simple process route without the use of water resources and generation of tailings, raises the final product to the category of organic fertilizer, which can represent an extra commercial appeal. All these important environmental initiatives not only reduce the impact of the project on the natural environment but also provide important cost savings and decreases risk.

Table 3 – Comparative table of Phase 1 DANF (this announcement) vs. Phase 1 Phosphate Concentrate (BFS – March 2018)

	Phase 1 DANF (this announcement)	Phase 1 Phosphate Concentrate (BFS – March 2018)				
Directly affected area	93 ha	412 ha				
Tailing dam	No	Yes				
Water dam	No	Yes				
Operational life	18 years	3.5 years				
ROM	5.1 Mt	5.0 Mt				
Total Production	4.9 Mt	1.0 Mt				
Waste	2.5 Mt	7.0 Mt				
CAPEX	AUD 9.72 million and AUD 10.57 million with contingency	AUD 112.1 million and AUD 125.1 million with contingency*				
OPEX	11.87/tonne	76.10/tonne**				

<sup>\*</sup>CAPEX originally reported in USD of 75.6 million and 83.9 million with contingency

## **Next Steps**

The Company was granted the Preliminary License (LP) by the State Government Agency (FEPAM) on 15<sup>th</sup> October 2019. After the issuing of the Preliminary License (LP) for Três Estradas Phosphate Project the Company started the work to obtain the Installation License (LI), which provides the necessary authorisation to initiate construction and start the development of the mine site.

The detailed engineering for the Project Phase 1, considering the DANF production, is currently on course and should be presented to FEPAM, as part of the LI permitting, in June 2020.

The Company has engaged Integrar Gestão e Inovação Agropecuária (<a href="http://www.integrarcampo.com.br/">http://www.integrarcampo.com.br/</a>), to undertake a series of agronomic efficiency tests. Integrar has a field test station located in Capivari do Sul – RS which is managed by Dr. Felipe Carmona, an agronomist with over 20 years of experience in agronomic researches. The agronomic tests are extremely necessary as they will determine the DANF efficiency in distinct crops. Currently, in the Brazilian summer, the tests are being conducted with soybean in the field and maize in pots. After the harvest wich will occur in March 2020, the test work will enter in the second stage, Brazilian winter, with ryegrass and wheat replacing the soybean and maize, respectively. First results of these yield tests are expected by April 2020 and will be announced to shareholders when completed.

AUTHORISED FOR ISSUE TO ASX BY FERNANDO TALLARICO, MANAGING DIRECTOR OF AGUIA RESOURCES LIMITED

## For further information, please contact:

For more information in relation to the review or about Aguia projects, please contact Christina McGrath, Chair of the Board at <a href="mailto:cmcgrath@aguiaresources.com.au">cmcgrath@aguiaresources.com.au</a> and Fernando Tallarico, Managing Director at <a href="mailto:tmcgrath@aguiafertilizantes.com.br">tmcgrath@aguiaresources.com.au</a> or visit's Aguia's website at <a href="mailto:www.aguiaresources.com.au">www.aguiaresources.com.au</a>.

<sup>\*\*</sup> OPEX originally reported in USD 51.30/tonne. Exchange rate used is USD \$1.00 = AUD 1.48

For enquiries in **North American** please contact Spyros Karellas, Investor Relations North America at <a href="mailto:spyros@pinnaclecapitalmarkets.ca">spyros@pinnaclecapitalmarkets.ca</a> or (416) 433-5696

## **About Aguia:**

Aguia Resources Limited, ("Aguia") is an ASX listed company whose primary focus is on the exploration and development of mineral resource projects in Brazil including copper and phosphate. Aguia has an established and highly experienced in-country team based in Rio Grande State, Southern Brazil. Aguia now has multiple copper targets. It has undertaken extensive geophysical analysis and plans to commence drilling in Q1 2020. Aguia is also in the pre-production stage for a low cost natural phosphate fertiliser which is expected to be operational in Q4 2021.

## **JORC Code Competent Person Statements:**

The information in this report that relates to an Independent Technical Report that was prepared by GE21 Consultoria Mineral Ltda (GE21) and entitled "Scoping Study of the Três Estradas Phosphate Project – Phase 1". This document is dated February 10, 2020 and has been reviewed and signed-off by Mr. Guilherme Gomides Ferreira, a Mining Engineer and employee of GE21, registered as Competent Person in the AIG (Australian Institute of Geoscientists). Mr. Ferreira has sufficient relevant experience to the style of mineralization, mining methods and process to qualify as a Competent Person as defined in the JORC Code (2012). The report compilation was done by Bernardo H C Viana, a geologist and full time director and owner of GE21 and is registered as Competent Person in the AIG (Australian Institute of Geoscientists). Mr. Bernardo Viana has sufficient relevant experience to the style of mineralization to qualify as a Competent Person as defined in the JORC Code (2012). Mr. Viana also meets the requirements of a qualified person under the AIM Note for Mining, Oil and Gas Companies. and Mr. Porfirio Cabaleiro Rodriguez. Mr Rodriguez a Mining Engineer and full time director and owner of GE21 and is registered as Competent Person in the AIG (Australian Institute of Geoscientists, he has sufficient relevant experience to the style of mineralization to qualify as a Competent Person as defined in the JORC Code (2012).Mr. Viana, Mr. Ferreira and Mr. Rodriguez consent to the inclusion in this report of the matters based on the GE21 study in the form and context in which it appears.

## Caution regarding forward-looking information:

This press release contains "forward looking information" within the meaning of applicable Canadian securities legislation. Forward looking information includes, without limitation, statements regarding the next steps for the project, timetable for development, production forecast, mineral resource estimate, exploration program, permit approvals, timetable and budget, property prospectivity, and the future financial or operating performance of Generally, forward looking information can be identified by the use of forward-looking terminology such as "plans", "expects" or "does not expect", "is expected", "budget", "scheduled", "estimates", "forecasts", "intends", "anticipates" or "does not anticipate", or "believes", or variations of such words and phrases or state that certain actions, events or results "may", "could", "would", "might" or "will be taken", "occur" or "be achieved". Forward-looking information is subject to known and unknown risks, uncertainties and other factors that may cause the actual results, level of activity, performance or achievements of the Company to be materially different from those expressed or implied by such forward-looking information, including, but not limited to: general business, economic, competitive, geopolitical and social uncertainties; the actual results of current exploration activities; other risks of the mining industry and the risks described in the Company's public disclosure. Although the Company has attempted to identify important factors that could cause actual results to differ materially from those contained in forward-looking information, there may be other factors that cause results not to be as anticipated, estimated or intended. There can be no assurance that such information will prove to be accurate, as actual results and future events could differ materially from those anticipated in such statements. Accordingly, readers should not place undue reliance on forward looking information. Company does not undertake to update any forward-looking information, except in accordance with applicable securities laws.



# TRÊS ESTRADAS PROJECT INDEPENDENT TECHNICAL REPORT -

Scoping Study - Memorandum Lavras do Sul, RS, BRASIL

Prepared by GE21 Ltda on behalf of:

## **Aguia Resources**

Effective Date: 04/04/2018
Issue Date: 02/11/2020

## Authors:

Bernardo H. C. Viana – (Geologist ) MAIG

Porfirio Cabaleiro Rodriguez – (Mining Engineer), MAIG

Guilherme Gomides Ferreira - (Mining Engineer.) MAIG

Leonardo Soares (Geologist) MAIG





Authors:

Porfírio Cabaleiro Rodriguez	Mining Engineer	BSc (Mine Eng), MAIG
Bernardo Horta Cerqueira Viana	Geologist	BSc (Geo) MAIG
Guilherme Gomides Ferreira	Mining Engineer	BSc (Mine Eng) MAIG
Leonardo Soares	Geologist	BSc (Geo) MAIG

Effective Date April 04, 2018

Issue Date: February 11<sup>th</sup>, 2020

**GE21 Project N°:** GE21\_191206

Version: Final

Work Directory: S:\Projetos\Aguia-Resorces\191206-PEA-Três-Estradas

Print Date: February 11, 2020

Copies: Aguia Resources. (1)

GE21 Consultoria Mineral (1)

#### **Document Modifications**

Version	Description		Author(s)	Date
This is a scanned signature held on file by Company. The person and signatory consents to its use only for the purpose of this document		This is a scanned signature held on file by Company. The person and signatory consents to its use only for the purpose this document		ise only for the purpose of
	Porfirio Cabaleiro Rodriguez		Bernardo H de C	C Viana
Mining Eng Director		Geologist - Director		ector

This is a scanned signature held on file by Company. The person and signatory consents to its use only for the purpose of this document

This is a scanned signature held on file by Company. The person and signatory consents to its use only for the purpose of this document

Cuilherme Gomides Ferreira

Mining Engineer – Project Coordinator.

This is a scanned signature held on file by Company. The person and signatory consents to its use only for the purpose of this document

Leonardo Soares

Geologist

# UNITS, SYMBOLS AND ABBREVIATIONS

Abbreviations						
Long Form	Short	Notes				
A million years	Ма					
Australian Institute of Geoscientists	AIG	Professional association				
Azimuth by Dynamic Anisotropy tools	Az_Din					
Brazil	BR					
Centimetre	cm					
Coefficient of variation	CoefVar					
Compensação Financeira por Exploração Mineral	CFEM					
Competent Person	СР					
Diamond drill	DD					
Dip	DIP	Direction or angle that the plane of a rock formation makes with horizontal				
Dip by Dynamic Anisotropy tools	Dip_Din					
East	E					
Hectare	ha					
Indicated resource	Ind					
International System of Units	SI					
IRPJ	IR	Income Tax				
Kilometre	km					
Life of mine	LOM					
Major radius/ minor radius ratio of variogram ellipsoid	RM					
Major radius/semi minor radius ratio of variogram ellipsoid	RSM					
Maximum	Max					
Measured resource	Mea					
Medida Provisória	MP	Provisional Decree				
Meter	m					
Millimetre	mm					
Minimum	Min					
North	N					
Ordinary Kriging	OK					

Abbreviations							
Long Form	Long Form Short						
A million years	Ма						
Plano de Controle Ambiental	PCA	Environmental Control Plan					
Qualified Person	QP						
Quality Assurance and Quality Control	QAQC						
Run-of-Mine	ROM	Run-of-mine					
Social Contribution	CSLL						
South	S						
South American Datum	SAD	South American Datum					
Standard deviation	StDev						
Strip Ratio	SR	Total waste(t)/Total mineral(t)					
Three-dimensional	3D						
Variographic range 1	a1						
Variographic range 2	a2						
Variographic sill 1	c1						
Variographic sill 2	c2						
West	W						

# **ÍNDEX**

INTRO	DUCTION	1
OBJE	CTIVE	4
LOCA	L RESOURCES AND INFRASTRUCTURE	4
GEOL	OGY	5
EXPLO	ORATION	7
DRILL	ING	8
SAMP	LE PREPARATION, ANALYSES AND SECURITY	10
MININ	G METHODS	17
9.1		
9.2	Geotechnics	17
9.3		
9.4		
9.5	•	
9.6	Mine Fleet Sizing	35
9.7	Mine Layout	36
RECO	VERY METHODS	38
CAPE	X and OPEX	39
ECON	OMIC ANALYSIS	40
12.1	Taxes	40
12.2	Discounted Cash Flow	40
12.3	Sensitivity Analysis	42
CONC	LUSION AND RECOMMENDATION	43
REFE	RENCES	43
	OBJECT LOCA GEOL EXPLORED TO SAMP MINER MININ 9.1 9.2 9.3 9.4 9.5 9.6 9.7 RECO CAPE ECON 12.1 12.2 12.3 CONC	9.2 Geotechnics

## **FIGURES**

Figure 1 – Project Location Map	1
Figure 2 – Tenement permit areas - location map	3
Figure 3 – Três Estradas Phosphate Deposit landscape	4
Figure 4 – Regional Geological Map -Três Estradas Project	6
Figure 5 – Drillhole location map and total magnetic field geophysical survey map	8
Figure 6 – Interpreted vertical NW-SE drillhole section	10
Figure 7 – Geological 3D model presenting mineralized lithologic domains	14
Figure 8 – Final Pit Design	20
Figure 9: Mine Scheduling	21
Figure 10 - Year 1	23
Figure 11 – Year 2	24
Figure 12 – Year 3	25
Figure 13 – Year 4	26
Figure 14 – Year 5	27
Figure 15 – Year 6	28
Figure 16 – Year 7	29
Figure 17 – Year 8	30
Figure 18 – Year 9	31
Figure 19 – Year 10	32
Figure 20 – Year 15	33
Figure 21 – Final	34
Figure 22 – Excavator Fleet Requirement per Year	35
Figure 23 – Truck Fleet Requirement per Year	36
Figure 24 – Três Estradas Project Layout	37
Figure 25 – Process Flowsheet	38
Figure 26 – NPV Sensitivity Diagram	42

## **TABLES**

Table 1 – Tenement Permits Area Summary	3
Table 2 – Aguia's drilling activities summary	9
Table 3 – QAQC samples summary	12
Table 4 – Drillhole database summary	13
Table 5 – Lithological and mineralization domains summary	13
Table 6 – Block model summary	14
Table 7 – Summary of Mineral Resource Estimate	16
Table 8 – Geotechnical Slopes	17
Table 9 – Optimization Parameters	18
Table 10 – Pit Optimization Results	19
Table 11 – Final Pit Design results	19
Table 12 – Mineable Resources	21
Table 13 – Mine Scheduling	22
Table 14 – Plant Equipment's	38
Table 15 – Summarized Project CAPEX	39
Table 16 – Mine OPEX Estimation	39
Table 17 – Taxes	40
Table 18 - Annual Cash Flow	41
Table 19: Discounted Cash Flow Result	42





## 1 INTRODUCTION

Aguia Resources Ltd. (Aguia) contracted GE21 Consultoria Mineral Ltda (GE21) to prepare a Technical Report and Scoping Study that is compliant with JORC (2012) for a Mineral Resources and Reserves of the Três Estradas Phosphate Project (Três Estradas Project). The Três Estradas Phosphate Project is located 320 kilometres (km) southwest of Porto Alegre, the capital city of Rio Grande do Sul State in southern Brazil (see Figure 1).



Figure 1 - Project Location Map

Aguia is an exploration and development company focused on Brazilian phosphate projects to supply the Brazilian agriculture sector. Aguia is listed on the Australian Stock Exchange (ASX) under the symbol AGR. The company's corporate offices are located in Sydney, Australia and Porto Alegre, Brazil. The company currently controls over 1,110 km² of land in the states of Rio Grande do Sul and Paraiba, containing phosphate mineralization, through exploration permits, which has acquired from the Brazilian National Department of Mineral Production (DNPM). The company seeks to develop its holdings of phosphate deposits into viable mining operations providing phosphate to Brazil's agriculture industry.

The Project was divided in three phases objecting the phosphate concentrated and aglime (agricultural lime, crushed limestone or dolomite used for soil treatment production)





**Phase 1 (Saprolite)**: Open pit mining of 1.3Mtpy (run-of-mine, or ROM) of saprolitic ore, to the processing plant, which will produce an average of 300ktpy of phosphate concentrate (phosrock);

**Phase 2 (Carbonatite)**: Mining an average of 3.3Mtpy (ROM) of Carbonatite ore, with expansion of the processing plant to produce 300,000tpy of phosphate concentrate and 2.8 Mtpy of aglime. 1 Mtpy of aglime will be sold, the remainder stored in a Tailings Dam.

**Phase 3 (Aglime):** Following mining operations., recovery of 1Mtpy of the remaining aglime from the tailings Dam.

Most recently Aguia started studies aiming to produce a Direct Application Natural Fertilizer (DANF) in Phase 1 (Saprolite) over the production of phosphate concentrate. The DANF production is based in the high natural P<sub>2</sub>O<sub>5</sub> grade in the saprolite (8.78% P<sub>2</sub>O<sub>5</sub> in average).

This report is related to the first Phase 1 of the project, where only saprolite rock will mined, considering the production of DANF.

All costs are expressed in Australian Dollars and an exchange rate used is AUD \$1.00 = R\$2.85.

GE21 professionals have completed a site visit to the Três Estradas Phosphate Project on December, 10 to 12, 2019.

Geologist Bernardo Viana, a professional with 18 years of geological and mining related experience ranging from execution, management and coordination of geology projects, to resource estimation in a variety of commodities including Fe, Mn Bauxite, Au, Cu, Ni, Zn and Phosphate in Brazil, Uruguay, Peru, Argentina, Venezuela, Colombia, Chile and Angola. He is a CP, member of the Australian Institute of Geoscientists ("MAIG") and is independent of Águia Resources.

Mining Engineer Porfirio Cabaleiro Rodrigues, who is a professional with more than 40 years of mining related experience, ranging from execution, management and coordination of mining projects, including to resource estimation in a variety of commodities including Fe, Au, U, Phosphates RRE, and W2O3 in South Americas. He is also a member of the Australian Institute of Geoscientists ("MAIG") and is independent of Aguia Resources.

Mineral Resource estimation and classification of Três Estradas Project was executed by Millcreek Mining Group, with a effective date of March 13, 2018, as verified by GE21 on NI43-101 Technical Report titled "Três Estradas Phosphate Project, Rio Grande do Sul, Brazil, issued on April 4,2018.

GE21 received data related to the mineral resource and verified that there are no flaws in the mineral resources model. GE21 agrees with Mineral Resource classification from Millcreek.

Três Estradas Phosphate Project area is situated at latitude -30.906137°, longitude -54.197328°. Mineral tenure is held through three mineral rights, all issued by the National Mining





Agency (ANM), previously Departamento Nacional de Produção Mineral (DNPM), as listed in Table 1.

The three mineral rights combined cover a total area of 2,075.34ha. Figure 2 shows the three exploration permits for Três Estradas. Aguia holds 100% interest in the three mineral rights permits covering the Três Estradas Phosphate Project area.

Table 1 - Tenement Permits Area Summary

ANM Permit	Issuing Date	Period	Expiry Date	Area (ha)	Status	Municipality/State	Title Holder
810.090/1991	8/16/2010	2	8/16/2012	1,000.00	Final Report Presented	Lavras do Sul/RS	Aguia Fertilizantes S.A.
810.325/2012	5/03/2017	3	5/03/2020	900.95	Permit Extension	Lavras do Sul/RS	Aguia Fertilizantes S.A.
810.988/2011	4/15/2015	3	4/15/2018	84.39	Extension Submitted	Lavras do Sul/RS	Falcon Petróleo S.A.
			Total Area	2,075.34			

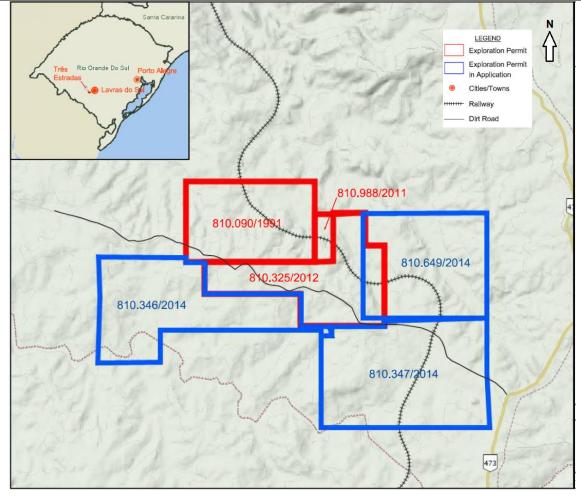


Figure 2 - Tenement permit areas - location map





The landscape surrounding Lavras do Sul and the Três Estradas Phosphate Project site can be characterized as low, gently sloping hills. The gentle hills and intervening valleys are a mix of Pampas grass lands, shrubs and small to medium height trees.

Três Estradas Phosphate Deposit is located between two hydrographic basins: the Santa Maria River Basin and the Camaquã River Basin. Elevation for the Três Estradas Phosphate Project area ranges from 249m to 367m with a mean elevation of 348m MASL for the deposit area (Figure 3).



Figure 3 - Três Estradas Phosphate Deposit landscape

## 2 OBJECTIVE

GE21 Consultoria Mineral Ltda. (GE21) was engaged by Aguia Resources to develop a Scoping Study on the phosphate deposit with focus in the potential production of a Direct Application Natural Fertilizer from the Saprolite rock during the Project Phase 1. This Scoping Study was developed in accordance with the provisions of JORC Code (2012).

The Scoping Study referred to in this report is based on low-level technical and economic assessments, and is insufficient to support estimation of Ore Reserves or to provide assurance of an economic development case at this stage, or to provide certainty that the conclusions of the Scoping Study will be realised.

The economic analysis presented in the chapter 12 was based on potentially recoverable resources

#### 3 LOCAL RESOURCES AND INFRASTRUCTURE

Electric power for the region is provided by Companhia Estadual de Energia (CEEE – State Electric Power Company). CEEE has 62 substations in Rio Grande do Sul with a total capacity of 8,237.4MVA and 6,056 km of transmission lines that are supported by 15,058 structures and operate voltages of 230, 138, and 69 kilovolts.





The water supply in the Lavras do Sul and Bagé municipalities is managed by the Rio Grande do Sul State water utility, CORSAN. Regional water demands are carefully managed during the summer months when demand is high due to local rice farming in order to avoid impact on the urban supply.

A railroad crosses through the Três Estradas Phosphate Project area and through Lavras do Sul. The railroad is operated by RUMO Logistics and links the cities of Cacequi and Rio Grande. The city of Rio Grande is the largest seaport in the state.

## 4 GEOLOGY

The Três Estradas Phosphate Project is situated in the Santa Maria Chico Granulitic Complex (SMCGC), part of the Taquarembó Domain (Figure 5). The SMCGC exposes the deepest structural levels within Brazil and may represent the western edge of the Precambrian Rio de la Plata Craton. The granulite complex is bounded to the northeast by the Ibaré Lineament, to the west by Phanerozoic cover, and to the south by Neoproterozoic Braziliano granites (potential melts of the granulite). The age of the granulite protolith is late Archean to early Paleoproterozoic (ca. 2.5-2.3 Ga), and can therefore be interpreted as the basement to the Taquarembó Domain and as an extension of the Valentines-Rivera Granulitic Complex within bordering Uruguay.

The Três Estradas deposit consists of an elongated carbonatite intrusion (meta-carbonatite and amphibolite) with a strike of 50° to 60°. The meta-carbonatite and amphibolite form a tightly folded sequence with limbs dipping steeply from 70° to vertical (90°). The surface expression of the intrusion is approximately 2.5 km along strike with a width of approximately 300m. The Late Archean to Early Proterozoic intrusion is intensely recrystallized and metamorphosed to amphibolite assemblages. The carbonatite intrusion is bound mostly by biotite gneiss along with meta-syenite along its northeast and southeast boundaries

Phosphate mineralization, occurring as the mineral apatite ( $Ca_5(PO_4)_3(F,CI,OH)$ ), is the primary mineralization of economic interest at Três Estradas. Apatite is the only phosphate-bearing mineral occurring in the carbonatites. At Três Estradas phosphate mineralization occurs in both fresh and weathered meta-carbonatite and amphibolite. Phosphate also becomes highly enriched in the overlying saprolite.





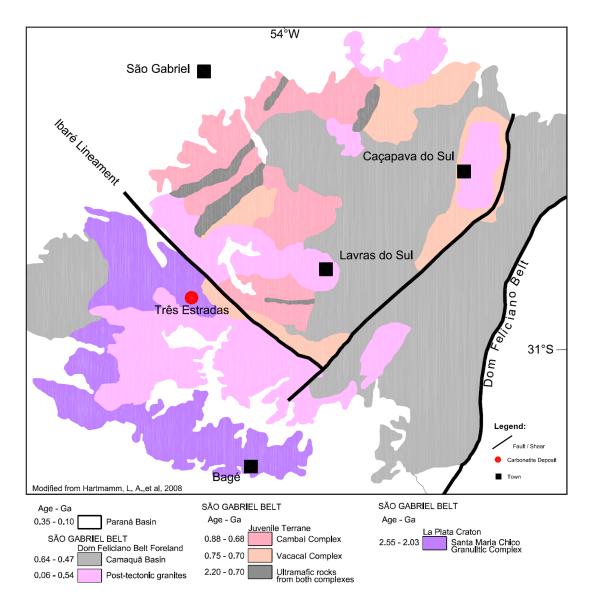


Figure 4 - Regional Geological Map -Três Estradas Project

The targeted area consists of an elongated carbonatite intrusion with a strike of 50° to 60° similar to that of the Cerro dos Cabritos Fault. Shear sense indicators suggest a sinistral sense of motion along this fault. The carbonatite and amphibolite form a tightly folded sequence with limbs dipping steeply from 70° to vertical (90°). The surface expression of the intrusion is approximately 2.5 km along strike with a width of approximately 300m.

With the exception of meta-syenite along its northeast and southeast boundaries, the carbonatite is surrounded by biotite gneiss of the SMCGC. The carbonatite is tightly folded and strongly foliated, resulting in a well-developed gneissic texture. Locally, abundant subparallel quartz veins are present resulting in elevated topographic ridges as the quartz is more resistant to weathering than the surrounding country rock. These veins range from a few centimetres to a couple of meters in width and can be up to 300m long. Also flanking the carbonatite is a minor unit of meta-tonalite with intercalated meta-carbonatite and amphibolite. The unit is characterized





by gneissic banding, a grey-green colour on weathered surfaces and a recrystallized granular texture.

## **5 EXPLORATION**

The geological mapping of the three exploration permits was executed by Aguia geologists on a scale of 1:10,000. Mapping was performed along north-south profiles at intervals of 100m. Within the area surrounding the meta-carbonatite, geologic mapping was completed at a scale of 1:1,000. Detailed mapping of the carbonatite complex was completed at a scale of 1:200. Images from Landsat 7, sensor ETM+ and Geoeye-1 satellites were used to help in the geological interpretation and in the understanding of physiographic and infrastructure aspects.

In March 2012, Aguia commissioned a detailed topographic survey of the meta-carbonatite area using differential GPS technology. The survey was carried out by Planageo – Servicos e Consultoria Ltda., from Caçapava do Sul, RS, Brazil. The survey comprised 35.35 kilometers, consisting of survey lines spaced 25m apart and control lines spaced 100m apart. In addition, relief points between the lines, borehole collars, and auger borehole collars from the first exploration campaign were used to build the topography. In December 2016, Aguia completed an expanded detailed topographic survey of the area to cover an extended area beyond the main deposit. The air survey was carried out by SAI (Servicos Aéreos Industriais) or Industrial Air Services, using Lidar technology (light detection and ranging) including a new set of orthorectified images.

Aguia executed a soil sampling program in the northern portion of the meta-carbonatite exposure. The program covered a small area of the meta-carbonatite along the southern edge of DNPM #810.090/91 to complement the historical soil sampling completed by Santa Elina. Soil samples were collected every 25m along lines spaced 100m apart, for a total of 52 soil samples. Results of both soil sampling programs were used to delimit  $P_2O_5$  anomalies in a northeast direction following the Cerro dos Cabritos Fault, to test for a continuation of the meta-carbonatite in that direction. Values higher than 1.42%  $P_2O_5$  were considered first order anomalies and values between 0.83% and 1.42%  $P_2O_5$ , were considered second order anomalies.

A total of 77 rock samples have been collected from within the project area. The majority of these samples represent meta-carbonatite. Assay results yielded up to 32%  $P_2O_5$  within the meta-carbonatite. Fresh or weathered carbonatite yielded mean values of 4% to 5%  $P_2O_5$ . Gneiss and meta-syenite rocks within the area did not return any significant  $P_2O_5$  grades. Few results are available from the amphibolite unit, as outcrops are scarce in the area.

Aguia made use of data from an airborne geophysical survey completed by CPRM, using rectified imagery for Total Magnetic Field (TMF), signal amplitude of TMF, First Derivative of the TMF, Uranium Concentration and Total Count of Gamma spectrometry. The magnetic anomalies identified in the airborne survey assisted in delineating areas of interest and led to Aguia completing a ground-based magnetic survey over the entire northern tenement area in





March, 2012 (Figure 5). The survey was carried out by AFC Geofisica, Ltda. from Porto Alegre, Brazil. The survey comprised 104 kilometers oriented north-south. Survey lines and control lines were spaced at 25m and 100m apart respectively.




Figure 5 - Drillhole location map and total magnetic field geophysical survey map

## 6 DRILLING

Aguia has completed five drilling campaigns on the Três Estradas area between 2011 and 2017. Drilling has included 139 core holes (20,509.5m), 244 reverse circulation (RC) holes (7,800.0m) and 487 auger holes (2,481.65m). Table 2 presents a summary of Aguia's drilling activities at Três Estradas. Figure 6 presents an example of interpreted vertical NW-SE drillhole section.





Table 2 - Aguia's drilling activities summary

Company	Drilling Campaign	Time Period	Туре	No. of Holes	Total Length (m)
	1	Oct - Nov 2011	Core	19	1,317.15
		Oct - 1107 2011	Auger	26	169.90
			Core	21	4,016.75
	2 es, 3	Jul - Oct 2012	Auger	158	994.65
Águio			RC	105	2,151.00
Águia Resources,		Nov 2014 - Jan 2015	Core	20	3,272.90
Ltd.			RC	49	1,153.00
Ltd.			Auger	203	818.70
		Oct - Dec 2015	Core	18	2,194.65
		Oct - Dec 2015	Auger	100	498.40
	5	Nov 2016 – Jun 2017	Core	61	9,708.05
3 1100 2		1107 2010 – Juli 2017	RC	90	4,496.00
			Total	719	30,791.15

Aguia used REDE Engenharia e Sondagens S.A. (REDE) to complete all core drilling in the five drilling campaigns at Três Estradas. Auger drilling was completed by Aguia personnel and RC drilling was undertaken by Geosedna Perfurações Especiais S.A. (Geosedna). All drill collars are surveyed using differential GPS both before and after drill hole completion. Coordinates are recorded in Universal Transverse Mercator (UTM) using the SAD69 Datum, Zone 21S. Following completion of a drill hole, collar locations are marked by concrete markers with an embedded plastic collar pipe and an aluminum tag identifying drill hole ID, coordinates, azimuth, dip, and penetration depth.

All core holes were drilled using wireline coring methods. HQ size (63.5mm diameter core) core tools were used for drilling through weathered material and NQ size (47.6mm diameter core) tools were used for drilling through fresh rock. Core recovery has exceeded 90% in 97% of all core holes.

All but 10 of the core holes (129) have been drilled as angle holes with dip angles ranging from -45° to -75°, with the majority drilled at -60°. Two principal orientations have been used in core drilling. Ninety-six (96) of the core holes have an azimuth bearing of 150°, with the remaining 33 angle holes having an azimuth of 330°. Beginning in the second drilling campaign at Três Estradas, down hole surveys were completed on core holes using a Maxibore II downhole survey tool. Readings are collected on three-meter intervals. A total of 96 core holes have received down-hole surveys at Três Estradas.

RC drilling was used to complete 244 holes with a cumulative length of 7,800.0m. All RC holes were drilled vertically (-90°) using 140mm button hammer bit. Holes were primarily drilled dry.





Auger drilling was completed by Águia personnel testing the extents of mineralization in the overlying saprolites. Auger holes were drilled to a maximum depth of 15m. Two tipper scarifier motorized augers were used to drill the auger holes.

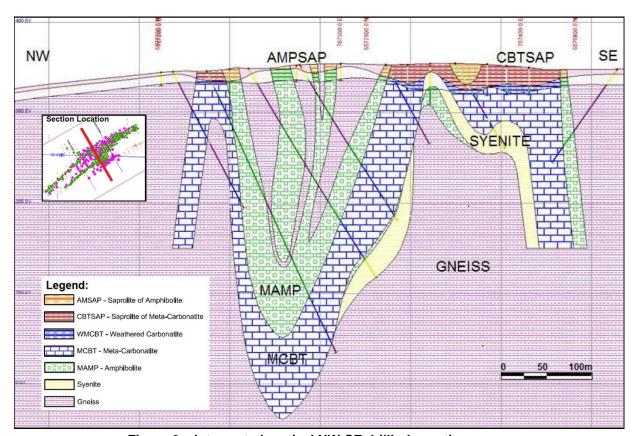


Figure 6 – Interpreted vertical NW-SE drillhole section

## 7 SAMPLE PREPARATION, ANALYSES AND SECURITY

According to Millcreek Mining Group, Aguia has followed standard practices in their geochemical surveys, core, RC and auger drilling programs. They have followed a set of standard procedures in collecting cuttings and core samples, logging and data acquisition for the project. Their procedures are well documented and meet generally recognized industry standards and practices.

All core logging is completed by Aguia geologists and directly entered into a comprehensive database program. Aguia's geologists are responsible for identifying and marking core intervals for sampling. Sample intervals range in length from 0.15m to 6.20m with 90% of all core samples falling within the range of 0.8m to 1.2m. Digital and hard copies of all sampling and shipment documentation are stored in the project office at Lavras do Sul. Documentation includes: geological logs, core photographs, core recovery records, portable XRF readings and down-hole surveys.





From the start of exploration activities up through October, 2012, ALS Laboratory in Vespasiano, MG was the primary facility used for the analysis of soil, rock and drilling samples. After October, 2012, all subsequent samples from Três Estradas were sent to SGS Geosol, also in Vespasiano, as the primary analytical laboratory.

The ALS laboratory in Vespasiano is primarily an intake and preparation facility. Samples are crushed and pulverized into rejects and pulps and entered into the ALS tracking system before being forwarded to ALS Peru S.A. in Lima or ALS Minerals in North Vancouver, Canada. The ALS laboratories used by Águia are commercial fee-for-service testing facilities and are independent of Águia. The SGS Geosol laboratory is a full analytical facility. SGS Geosol is an internationally recognized mineral testing laboratory. Its management system is accredited to ISO 9001:2008 by ABS Quality Evaluation Inc., Texas, USA. SGS Geosol is not specifically accredited for the methods used to analyze the samples submitted by Águia. The SGS Geosol laboratory is a commercial fee-for-service testing facility and is independent of Aguia.

XRF analysis has been used to determine major oxide amounts on all auger, core and RC samples following the same procedures outlined above for rock samples. Sample pulps are fused with lithium metaborate and analyzed by XRF for Al<sub>2</sub>O<sub>3</sub>, CaO, Fe<sub>2</sub>O<sub>3</sub>, K<sub>2</sub>O, MgO, MnO<sub>2</sub>, Na<sub>2</sub>O, P<sub>2</sub>O<sub>5</sub>, SiO<sub>2</sub>, and TiO<sub>2</sub>. All oxides are reported in weight percent. In addition, samples from the first campaign of drilling at Três Estradas were also subjected to the 31 element ICP analysis.

During the first drilling campaign in 2011, the specific gravity of 48 core samples were measured by SGS Geosol using a standard weight in water and weight in air methodology. Uncut core segments of approximately 15 to 20 centimetre lengths were wrapped in PVC film and submerged in water. Aguia took over this testing with all subsequent drilling following the same procedures used by SGS Geolsol. To date, 4,216 specific gravity measurements have been determined for Três Estradas.

For quality assurance and quality control of analyses (QA/QC), Aguia used a combination of reference samples, blanks, duplicate samples and umpire check assays. Aguia followed a protocol for accepting/refusing each batch of assays returned from the analytical laboratory. Reference, blanks and duplicate samples were inserted into the stream of drill samples such that one in 20 samples was a reference sample, one in every 30 samples was a blank sample, and one in every 30 samples was a duplicate sample. Table 3 summarizes the samples used to evaluate QA/QC of the drilling samples.





Table 3 - QAQC samples summary

Ту	pe	Core	%	RC	%	Total	%
Sample	Assays	16,046	67.29	7,800	32.71	23,846	100.00
GRE-3		15	0.06	104	0.44	119	0.50
Reference	GRE-4	182	0.76	0	0.00	182	0.76
Samples	ITAK-910	561	2.35	192	0.81	753	3.16
	ITAK-911	57	0.24	102	0.43	159	0.67
Blanks	Fine	466	1.95	237	0.99	703	2.95
Dialiks	Coarse	470	1.97	237	0.99	707	2.96
Check Assa	ays	478	2.00	301	1.26	779	3.27
Duplicates		733	3.07	412	412 1.73		4.80
Total QA/Q	C Samples					4,547	19.07

Aguia used two certified control samples, GRE-3 and GRE-4, prepared by Geostats Pty. Aguia had two samples prepared by Instituto de Technologia August Kekulé (ITAK) to be used as certified reference samples. Both samples were prepared from meta-carbonatite material sourced from Três Estradas.

Blank samples are used to monitor physical contamination during sample preparation. A coarse-grained blank was created using locally-sourced quartz to track possible carryover contamination of samples through crushing and pulverizing of samples. The fine-grained blank is used to monitor and track any other signs of physical contamination that may affect analytical results.

Duplicate samples were used to track analytical precision. Duplicate samples were prepared by creating two identical samples for an interval. The second pulp is re-inserted with a blind identity into the submitted samples. There are 1,145 pairs of duplicate samples for Três Estradas. Selected samples were routinely subject to a second umpire analysis as a further check to laboratory performance. There are 713 check assays for Três Estradas showing a strong correlation with R2 equal to 0.9992.

According to Millcreek Mining Group personnel results from quality assurance and quality control of analyses program is considered inside acceptance limits for the purpose of Mineral Resource classification. GE21 evaluated the procedures and results related to QA/QC during the site visit. GE21 did not detect flaws or inconsistencies in the QA/QC procedures. Results are inside acceptance limits for mineral industry.

## 8 MINERAL RESOURCES

The mineral resource model prepared by Aguia for Três Estradas used 139 core holes and 244 RC holes information gathered during the period of October 2011 to June 2017. Sampling information from auger holes are not considered in the model.

The database used for mineral resource evaluation includes 139 core holes (20,509.5m) and 244 RC holes (7,800m) for the Três Estradas deposit (Table 4)





Table 4 - Drillhole database summary

Drilling	Count	Cumulative Meters	Assay Intervals
Core Holes	139	20,509.5	16,046
RC Holes	244	7,800.0	7,800
Total	383	28,309.5	23,846

Aguia has developed a geologic block model of the Três Estradas Property phosphate deposit using GEMSTM software. Modelling was constructed by developing a series of vertical sections spaced at 50m intervals. Three-dimensional shells were developed by linking the vertical sections together with tie lines. Mineralization has an approximate strike length of 2,400m and extends to a depth of 370m below surface (Figure 7). Mineralized zones range in thickness from 5m to 100m. The outer mineralized envelopes were modelled into wireframe solids using a 3.00% P<sub>2</sub>O<sub>5</sub> cut-off grade. The model recognizes five mineralized, lithologic domains and nine non-mineralized domains as listed in Table 5.

Table 5 - Lithological and mineralization domains summary

Typology	Domain	Average Ordinary Kriging Density	Block Model Code	Description
	CBTSAP	1.60	120	Saprolite of Carbonatite
Z	WMCBT	2.80	110	Weathered Carbonatite
₹	MCBT	2.85	100	Meta-Carbonatite
MINERALIZED	AMPSAP	1.65	220	Saprolite of Amphibolite
Σ	MAMP	2.87	200	Amphibolite
	AMPSAP-			
	WASTE	1.77	22	Saprolite of Amphibolite Waste
	WMAMP-WASTE	2.83	21	Weathered Amphibolite Waste
	MAMP-WASTE	2.91	20	Amphibolite Waste
WASTE	W-SAP	1.81	32	Saprolite Waste (Meta-Syenite, Gneiss)
NAS	W-WEATH	2.59	31	Weathered Waste (Meta-Syenite, Gneiss)
>	W-ROCK	2.68	30	Fresh Rock Waste (Meta-Syenite, Gneiss)
	CBTSAP-WASTE	1.63	42	Saprolite of Carbonatite Waste
	WMCBT-WASTE	2.76	41	Weathered Carbonatite Waste
	MCBT-WASTE	2.80	40	Meta-Carbonatite Waste

Aguia constructed wireframes of the meta-carbonatite and the amphibolite. Meta-carbonatite is differentiated by weathering into three domains: saprolite (CBTSAP), weathered carbonatite (WMCBT), and fresh meta-carbonatite (MCBT). Amphibolite is separated into two domains: saprolite (AMPSAP) and fresh amphibolite (MAMP).





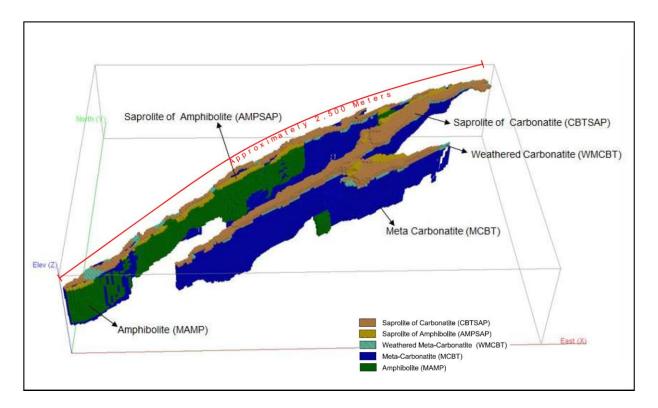


Figure 7 - Geological 3D model presenting mineralized lithologic domains

Grade estimations were made using ordinary kriging interpolation for all of the mineralized domains. All assays were composited to 1.0m lengths. All estimations are based on a homogeneous block model. Dimensions of the block model are displayed in Table 6.

Table 6 - Block model summary

Dimensions	Minimum	Maximum	Block Size	Number of blocks
Х	766,350	769,110	12	230
Υ	6,575,650	6,576,820	6	195
Z	-100	400	10	50
Rotation	40°			

Aguia has employed a high-grade limit was applied to reduce the influence of the high-grade values.

Aguia performed a series of variograms and variogram maps in GEMS mining software to model the spatial continuity of the six oxides (P<sub>2</sub>O<sub>5</sub>, CaO, Al<sub>2</sub>O<sub>3</sub>, Fe<sub>2</sub>O<sub>3</sub>, MgO, and SiO<sub>2</sub>) and for specific gravity of MCBT and MAMP geological domains.

The estimation for the six oxide variables (P<sub>2</sub>O<sub>5</sub>, CaO, Al<sub>2</sub>O<sub>3</sub>, Fe2O<sub>3</sub>, MgO, and SiO<sub>2</sub>) and specific gravity were done using ordinary kriging interpolation for all the domains: MCBT, WMCBT, MAMP, CBTSAP and AMPSAP. All estimations are based on 1.0m composites on a homogeneous block model with unitary dimensions of 12m N, by 6m E, and 10m in elevation rotated 40° in a clock-wise direction.





Three estimation passes were used with progressively relaxed search ellipsoids and data requirements based on the Variography:

- Pass 1: Blocks estimated in the first pass using half the distance of variogram range and based on composites from a minimum of three boreholes;
- Pass 2: Blocks estimated in the first two passes within the full range of the variogram and based on composites from a minimum of two boreholes; and
- **Pass 3:** All remaining blocks within the wireframe limits in an unconfined search not classified in the first two estimation passes.

The Grade estimate was validated by visual verification on adherence and consistence of drilling intercepts and wireframe and block model domains adherence. Validation on grade estimate was performed by statistical comparations over kriged grades and composited samples grades. Grade averages, standard deviations and swath plot graphs were checked. According to Millcreek Mining Group the adherence, smoothing on grade estimate, and global and local biases as inside acceptance limits.

The resource classification involved a two-stage process.

Stage 1: Relevant mathematical parameters were saved in the block model and the blocks.

Stage 2: The above variables were used as supporting mathematical variables for finalization of the resource classification process. At this stage, the resource blocks were coded manually for achieving the following:

Most of Measured category blocks were supported by three or more holes and nearly 20 composites;

Measured category blocks have at least one drill hole within half of the variogram range (major axis);

Most of indicated category blocks are supported by at least two drill holes and nearly 15 composites;

Measured category blocks have at least one drill hole within half of the variogram range (major axis);

Remaining blocks with a P<sub>2</sub>O<sub>5</sub> grade estimation were coded as an Inferred Resource.

The phosphate mineralization at the Três Estradas phosphate deposit is considered to be amenable to extraction using conventional open-pit mining and minerals processing methods.

The estimated in-situ resource identifies 87.03Mt of Measured plus Indicated material with an average grade of  $4.05\%~P_2O_5$ , using a minimum cut-off of  $3.0\%~P_2O_5$ . The in-situ estimate also identifies a further 26.58MT of Inferred resource, with an average grade of  $3.64\%~P_2O_5$ . Approximately 5% of the deposit (4.8Mt) is hosted in the saprolite ore which overlies the meta-





carbonatite and amphibolite ores. (For the purpose of this report, the term 'carbonatite' is inclusive of the relatively minor quantity of amphibolite ore, unless specifically stated otherwise.)

The mineral resource is defined here as the portion of the in-situ geologic resource for which there is a reasonable expectation of economic extraction. Using the Lerchs-Grossman algorithm, a mineable pit shell was developed using the above parameters. The pit shell captures the resources estimated in the block model that have reasonable prospects for economic extraction. Optimization parameters are derived from previous geologic studies and preliminary economic assessments of Três Estradas.

The Mineral Resource identifies 83.21 Mt of Measured and Indicated material with an average grade of 4.11%  $P_2O_5$  using a minimum cut-off of 3.0%  $P_2O_5$  (Table 7). The estimate also identifies 21.85Mt of Inferred material with an average grade of 3.67%  $P_2O_5$ . By classification, 79% of the resources contained within the mineable resource pit shell are Measured and Indicated with the remaining 21% of the resource classified as Inferred resource.

Table 7 - Summary of Mineral Resource Estimate

					Phosphate Proj 2 m x 6 m x 10	
Resource Classification	Domain	Tonnage (t x 1000)	P2O5 (%)	CaO (%)	P2O5 as Apatite (%)	CaO as Calcite (%)
	AMSAP	55	6.63	10.75	15.7	19.19
	CBTSAP	796	10.18	18.2	24.11	32.49
Measured	WMCBT	1,686	4.24	34.07	10.03	60.82
	MCBT	33,004	3.85	34.26	9.12	61.15
	MAMP	655	3.72	19.09	8.81	34.08
Total Meas	ured	36,196	4.01	33.59	9.5	59.95
	AMSAP	653	5	11.49	11.85	20.5
	CBTSAP	3,834	9.21	16.24	21.82	28.99
Indicated	WMCBT	1,026	4.38	34.57	10.39	61.71
	MCBT	36,984	3.67	35.08	8.69	62.62
	MAMP	4,517	3.98	19.63	9.43	35.04
Total Indic	ated	47,014	4.18	31.72	9.91	56.63
Total Measu Indicated Res		83,210	4.11	32.53	9.73	58.07
	CBTSAP	45	5.41	20.17	12.82	36.01
Informed	WMCBT	45	3.93	33.86	9.32	60.44
Inferred	MCBT	20,247	3.65	34.72	8.64	61.98
	MAMP	1,508	3.89	19.21	9.22	34.3
Total Infe	rred	21,845	3.67	33.62	8.69	60.01

<sup>\*</sup> Mineral resources are not mineral reserves and do not have demonstrated economic viability. All numbers have been rounded to reflect relative accuracy of the estimates. Mineral resources are reported within a conceptual pit shell at a cut-off grade of 3% P<sub>2</sub>O<sub>5</sub> Mineral Resource classification of Três Estradas Project was performed by Millcreek Mining Group March 13, 2018.





## 9 MINING METHODS

#### 9.1 Introduction

The Três Estradas Project will be an open pit operation utilizing an own mining fleet with a hydraulic excavator 2.0m<sup>3</sup> of capacity and 10m<sup>3</sup> haul trucks, associated with correspondent ancillary equipment. The mine planning model adopted is a "diluted" model, adding approximately 5% dilution and 95% of recovery to the source model.

The disposal of waste rock will be executed on an area close to the pit. The site shall be adequately prepared to include drainage at its base and channels to direct the flow of water with the aim of aiding geotechnical stability and mitigating the erosion of the stockpiled material. The operation of this phase, in accordance with the ascending method, shall begin during the construction of the heap at the base of this area. Waste rock will be disposed by truck, which will then be uniformly distributed and levelled by an operator using a tractor. The procedure is then repeated, stacking another bank above the original one, while maintaining a ramp for the trucks to be able to access the area.

#### 9.2 Geotechnics

Table presents the geotechnical parameters that were adopted. The data was provided by Aguia Resources (WBH115-16-AGUI-RTE-0002\_REV\_A\_eng\_summary document developed by Walm Engenharia e Tecnologia Ambiental) and showed in Table 8.

Table 8 – Geotechnical Slopes

Lithotype	Face angle (º)	Bench width (m)	Bench height (m)	Inter-ramp general slope (°)
Soil/Saprolite	45	7.2	15	34
Others	75	13.5	30	55

<sup>\*</sup>In Project Phase 1, only the saprolite lithotype data was considered.

## 9.3 Pit Optimization

The determination of the optimal pit was based on:

- The definition of the economic and geometric parameters in order to produce the economic function and legal and proprietary restrictions;
- A calculation of the interlocking of optimal pits using Geovia Whittle 4.3 software;
- The selection of the minimum optimal pit with enough mineralized material to supply a production of 300 ktpa during Life of Mine (LOM).

The economic and geometric parameters were defined from a combination of first principles and GE21's database of projects of similar scale and characteristics.

The sequence of optimal pits was obtained by varying the revenue factor from 10% to 100% with respect to the product's selling price. To determine the evolution of the pits over time,





an annual production scale of 300 ktpa of ROM was established, at an Annual Discount Rate of 8%. Table 9 presents the pit optimization first principle parameters used to definition the sequence of pits, and Table 10 Presents the pit optimization results of the Três Estradas Project.

**Table 9 - Optimization Parameters** 

		– Optimization i a		
	Item	T	Unit	Value
			Exchange rate (Australian Dollar)	2.85
	Economic Parameters	Sell Price	AUD \$/t com P <sub>2</sub> O <sub>5</sub> CBTSAP	72.0
			AUD \$/t com P <sub>2</sub> O <sub>5</sub> AMPSAP	43.2
			Measured	
	Resources	Class	Indicated	
			Inferred	
	ROM	Density	g/cm³	model
	KOW	Grade	%	model
	Mining	Recovery	%	98
	willing	Dilution	76	2
			Unit	Value
Physical	Block Model	X		12
	Block Wodel	Υ	m	6
		Z		10
	Slope Angle	Degree	0	34
	Mass Recovery		%	95
	Cut off Cuada	Grade	Unit	Value
	Cut-off Grade	P <sub>2</sub> O <sub>5</sub>	%	3
		Ore	ALID #/t mov	2.32
	Costs	Waste	AUD \$/t mov.	2.32
		Process	AUD \$/t.fed	4.81
		Selling Cost and G&A	AUD\$/t DANF	3.34





The Table 10 show the pit optimization results and choose pit it's highlighted.

Table 10 - Pit Optimization Results

Pit	Rev Factor	Rock (Mt)	Ore (Mt)	Strip Ratio	P <sub>2</sub> O <sub>5</sub> (%)
1	0.3	6.89	5.39	0.28	8.31
2	0.33	7.16	5.46	0.31	8.29
3	0.36	7.34	5.50	0.33	8.28
4	0.39	7.39	5.51	0.34	8.28
5	0.42	7.43	5.52	0.35	8.28
6	0.45	7.53	5.54	0.36	8.27
7	0.51	7.54	5.54	0.36	8.27
8	0.54	7.60	5.55	0.37	8.27
9	0.60	7.61	5.55	0.37	8.27
10	0.63	7.63	5.55	0.37	8.27
11	0.80	7.64	5.55	0.38	8.27
12	1.00	7.66	5.55	0.38	8.27

## 9.4 Pit Design

The Mine Design or Pit Design, consists of projecting, based on an optimal pit, an operational pit that allows for the safe and efficient development of mining operations.

The methodology consists of establishing an outline of the toes and crests of the benches, safety berms, work sites and mining site access ramps while adhering to the geometric and geotechnical parameters that were defined. GE21, due the nature of the report does not project any ramp or primary access in the pit design. The assumptions that were adopted for the operationalization of the final pit shells for each period of mining were:

- Minimize the loss of mineralized material;
- Define the access routes to attain shorter average transport distances.

Table 11 presents the geometric parameters that were adopted to develop the mine design for each end of period. The data was obtained from Três Estrada BFS repot provided by Aguia Resources and validated by GE21 technical team. Figure 8 presents the Final Pit Design results.

Table 11 - Final Pit Design results

Description	Unit	Value		
Road Ramp width	m	10		
Ramp maximum grade	%	10		
Face Angle	degree	45		
Slope Angle	degree	34		
Bench height	m	10		
Berm width	m	5		

Aguia Resources; Três Estradas Project; Lavras do Sul; RS, Brasil Scoping Study - Memorandum - February 11,2020





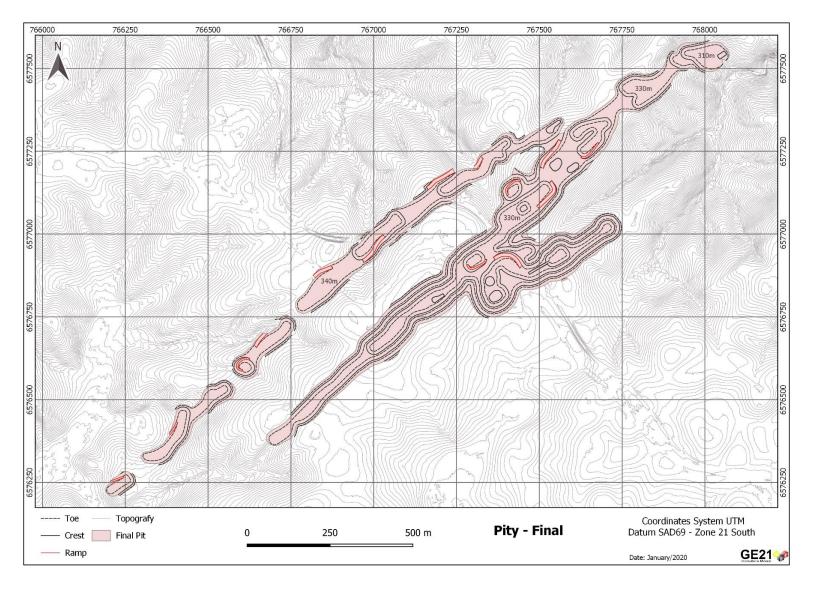


Figure 8 – Final Pit Design





The Mineable Resources result is shown in Table 12.

Table 12 - Mineable Resources

	Block dimensions 12x6x10 (m) Mine Recovery 98%, Dilution 2% (Effective date 04/04/2018)										
	$\begin{array}{c ccccccccccccccccccccccccccccccccccc$										
Mea	0.7	10.6	18.8	5.9	30.9	0.5	19.9	0.9	5.1		
Ind	4.4	8.5	15.5	5.1	33.1	0.5	17.9	0.8	6.3		
Inf	0.04	5.3	20.0	5.4	28.9	0.5	12.0	0.5	6.6		
Total ROM	5.1	8.79	15.94	5.17	32.77	0.50	18.15	0.8	6.17		
Waste	2.5		•								
SR	0.49										

Mineable Resources were estimated following the parameters: Sell price for DANF= AUD\$ 72,00 and for Amphibolite Phosphate Concentrated -AUD\$ 43.20

Mining costs: AUD\$ 2.32 /t mined, processing costs: AUD\$ 4.81 /t milled and G\$A:AUD\$ 3.34/t DANF,

Dilution 0% and Recovery 98%

Final slope angle: 34°

The Competent Person for the estimate is Guilherme Gomides Ferreira, BSc. (MEng), MAIG, an employee of GE21

## 9.5 Mine Scheduling

The mine production scheduling was generated in GEOVIA Minesched™ 9.1.0, where the following assumptions used were:

- Production rate: 300kt of ROM after 3 years of ramp up;
- P<sub>2</sub>O<sub>5</sub> grade stabilization for Carbonate;
- Increasing Stripping Ratio

The mine scheduling results are presented at Figure 9: Mine Scheduling and at Table 13 below and in the Figure 10 to Figure 21 present the final pit design of years 1 to 10,15 and 18.

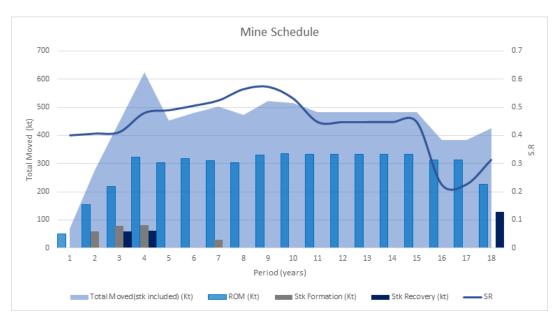


Figure 9: Mine Scheduling





Table 13 - Mine Scheduling

						ROI	M												
			CBTSAP									AMI	PSAP					Waste	S.R
Mass	P <sub>2</sub> O <sub>5</sub>	CaO	MgO	MnO <sub>2</sub>	Fe <sub>2</sub> O <sub>3</sub>	K <sub>2</sub> O(%)	SiO <sub>2</sub>	Al <sub>2</sub> O <sub>3</sub>	Mass	P <sub>2</sub> O <sub>5</sub>	CaO	MgO	MnO <sub>2</sub>	Fe <sub>2</sub> O <sub>3</sub>	K₂O(%)	SiO <sub>2</sub>	Al <sub>2</sub> O <sub>3</sub>		J.N
Kt				%					Kt				%	ı				kt	
42.2	11.6	14.4	1.89	0.91	24.4	0.09	32.1	5.2	7.8	3.1	9.6	7.04	0.38	16.7	1.42	41.2	9.9	20.1	0.40
140.3	10.2	14.9	1.93	0.93	19.8	0.31	34.3	6.7	15.0	3.7	8.9	6.05	0.38	16.2	1.52	42.1	9.9	63.3	0.41
203.5	8.7	11.6	2.20	1.07	23.9	0.20	34.7	6.6	16.2	3.8	12.1	7.64	0.42	17.2	0.91	40.4	7.2	90.8	0.41
231.3	10.7	18.5	4.42	0.76	16.7	0.21	31.0	5.4	92.0	4.7	11.6	7.53	0.40	15.7	1.01	40.2	8.6	155.4	0.48
240.3	10.8	14.9	3.42	1.22	19.5	0.30	34.3	5.7	64.1	4.9	7.6	3.71	0.51	15.6	1.21	44.0	11.3	149.3	0.49
270.9	10.8	18.5	4.07	0.94	20.6	0.16	27.2	5.1	47.8	3.3	9.1	6.57	0.45	15.1	1.34	42.3	10.0	161.5	0.51
279.5	9.5	19.0	4.76	0.76	18.8	0.45	27.7	5.6	30.3	3.7	10.7	8.48	0.40	16.4	1.57	39.9	8.3	162.8	0.53
260.9	10.2	14.7	4.04	0.93	23.2	0.30	29.0	5.8	41.3	6.6	11.1	8.82	0.62	16.4	0.38	36.3	7.0	170.8	0.57
283.7	10.4	15.6	4.59	0.91	19.4	0.52	31.7	6.3	47.6	6.7	11.1	6.29	0.58	16.1	0.85	38.3	8.3	190.1	0.57
286.3	10.8	17.1	4.35	1.01	18.6	0.37	30.1	5.8	49.3	3.7	12.9	8.10	0.41	15.7	1.20	40.4	8.0	178.7	0.53
1 551.4	9.6	17.0	5.52	0.91	18.0	0.44	30.5	5.2	115.4	7.3	11.5	8.94	0.69	15.7	0.65	36.7	7.1	747.3	0.45
618.7	5.5	16.4	5.60	0.55	13.5	0.59	34.9	6.6	144.7	4.1	12.9	8.66	0.40	14.3	1.23	40.1	8.5	412.8	0.54
4 408	9.4	16.5	4.69	0.87	18.4	0.40	31.2	5.7	672	5.11	11.2	7.6	0.49	15.5	1.04	39.8	8.5	2 502.9	0.49

				Product				
Mass (95% Recovery)	P <sub>2</sub> O <sub>5</sub>	CaO	MgO	MnO <sub>2</sub>	Fe <sub>2</sub> O <sub>3</sub>	K <sub>2</sub> O(%)	SiO <sub>2</sub>	Al <sub>2</sub> O <sub>3</sub>
Kt				%				
47.5	9.5	13.9	2.58	0.84	20.4	0.44	35.0	6.90
91.2	9.5	13.9	2.58	0.84	20.4	0.44	35.0	6.90
190.3	9.3	12.5	2.12	1.03	23.1	0.21	34.4	7.59
288.6	10.1	16.8	4.07	0.81	18.1	0.23	32.0	5.92
289.2	9.6	13.3	3.48	1.07	18.7	0.49	36.4	6.97
302.8	9.7	16.5	4.60	0.84	19.4	0.41	30.3	6.21
265.5	9.5	19.0	4.76	0.76	18.8	0.45	27.7	5.65
287.1	9.7	14.2	4.69	0.89	22.3	0.31	30.0	5.98
314.8	9.9	15.0	4.83	0.86	18.9	0.57	32.6	6.62
318.8	9.8	16.4	4.90	0.92	18.2	0.49	31.6	6.16
1 583.5	9.4	16.6	5.75	0.89	17.9	0.46	30.9	5.37
846.8	5.0	15.0	6.52	0.50	14.0	0.79	36.6	6.00
4 855	8.72	15.8	5.13	0.82	18.0	0.50	32.5	6.0





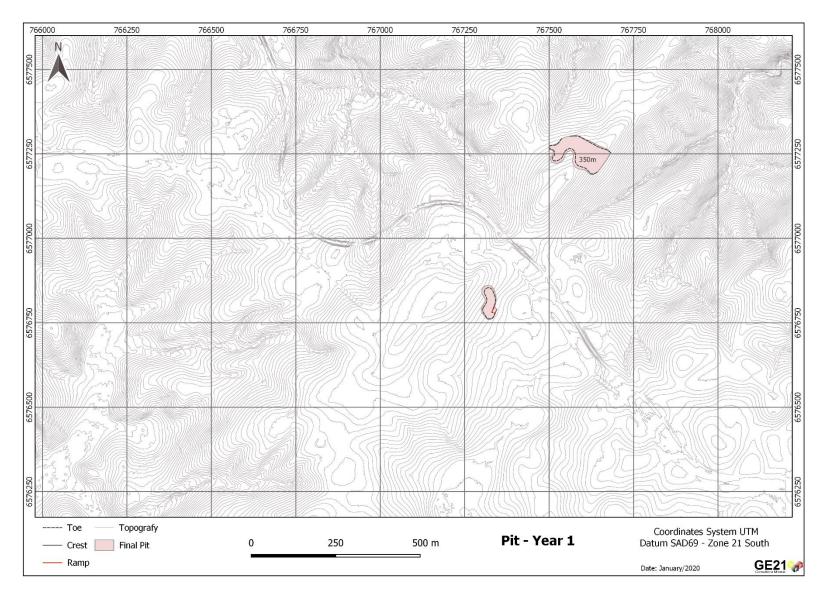


Figure 10 - Year 1





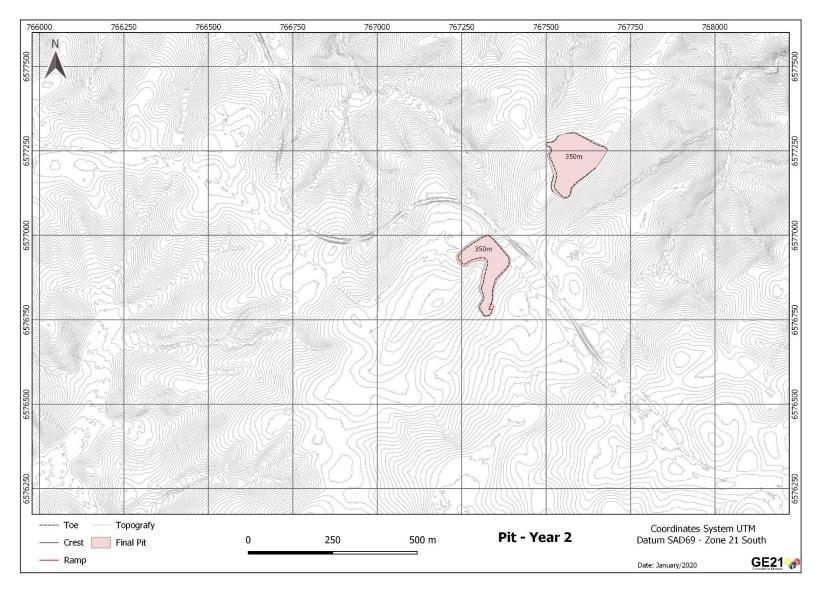


Figure 11 – Year 2





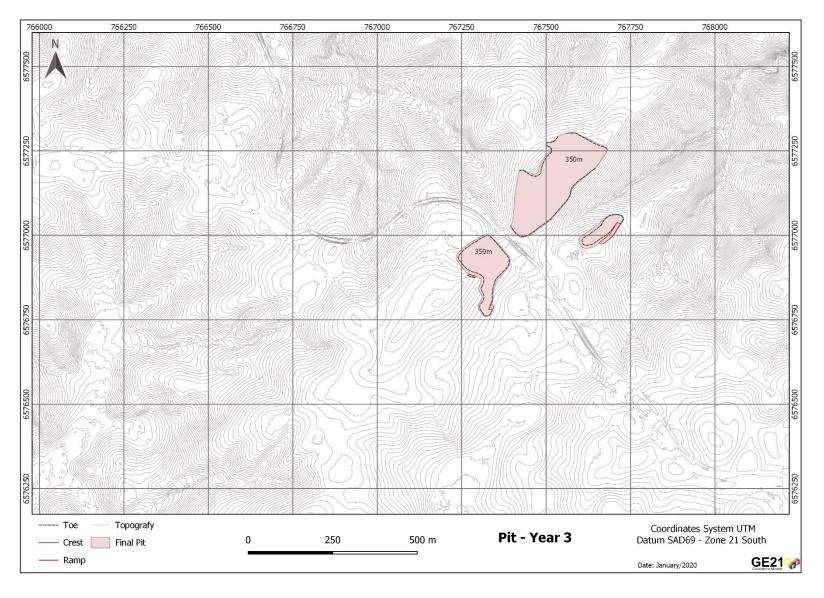


Figure 12 – Year 3





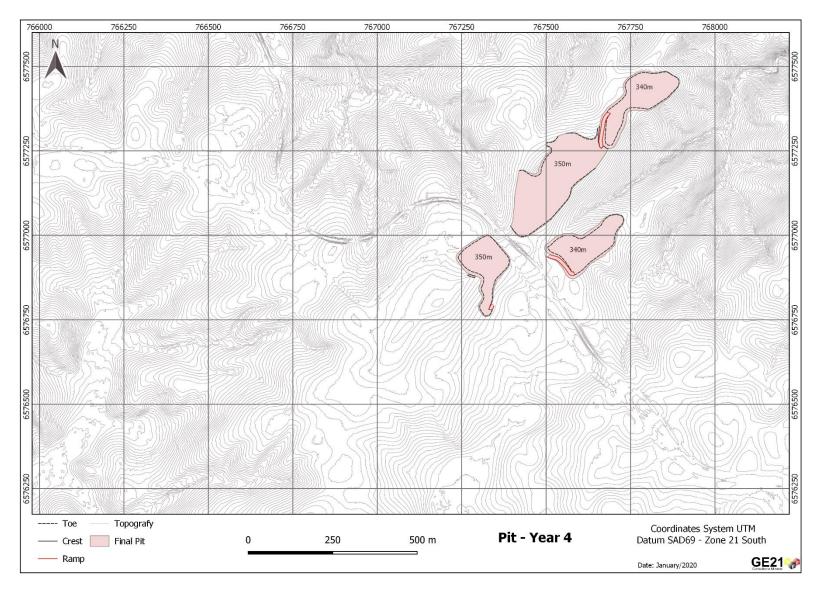


Figure 13 – Year 4





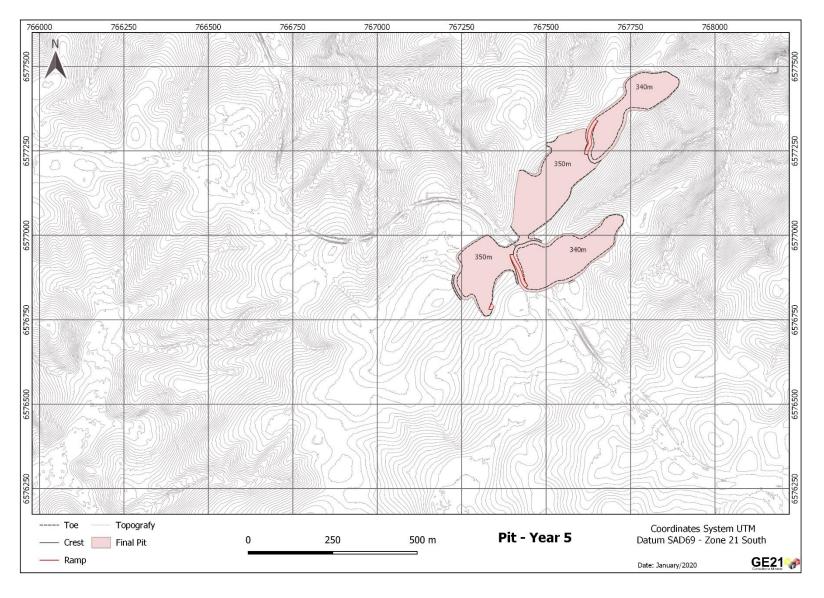


Figure 14 – Year 5





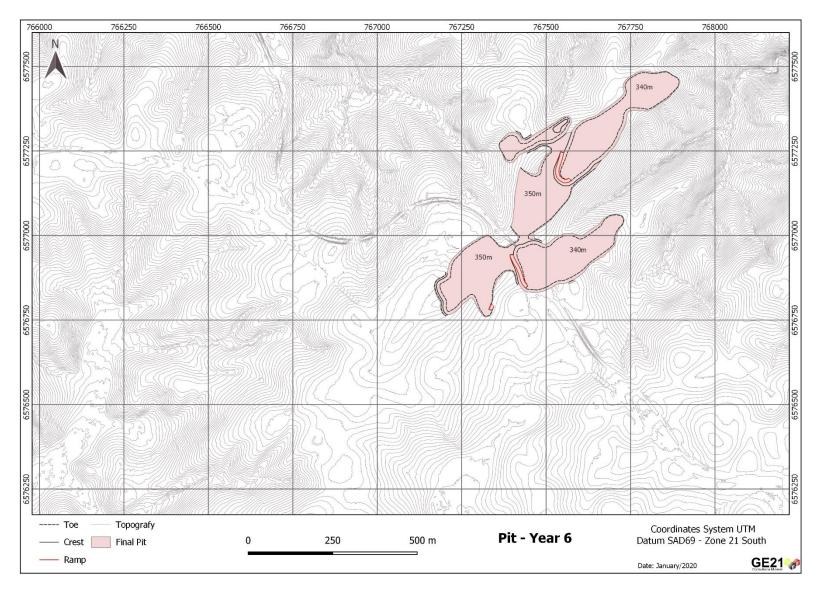


Figure 15 – Year 6





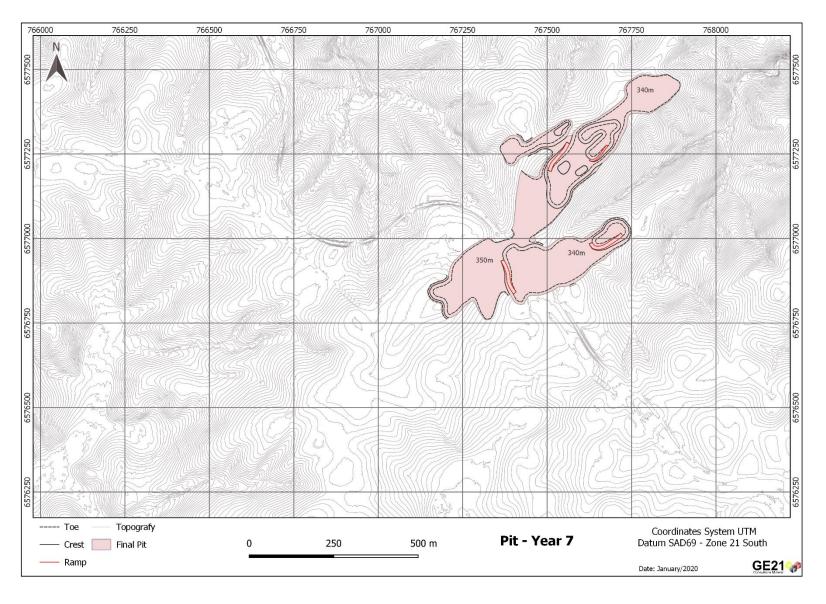


Figure 16 – Year 7





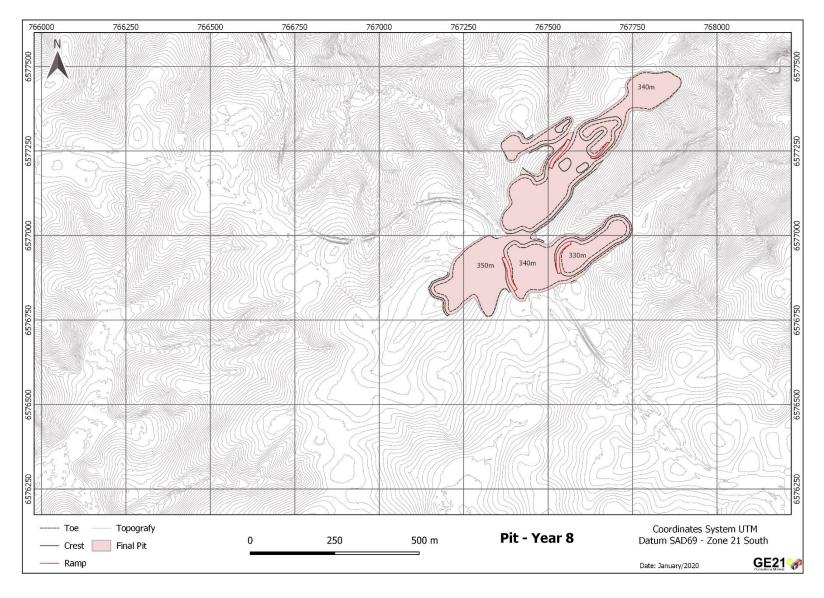


Figure 17 – Year 8





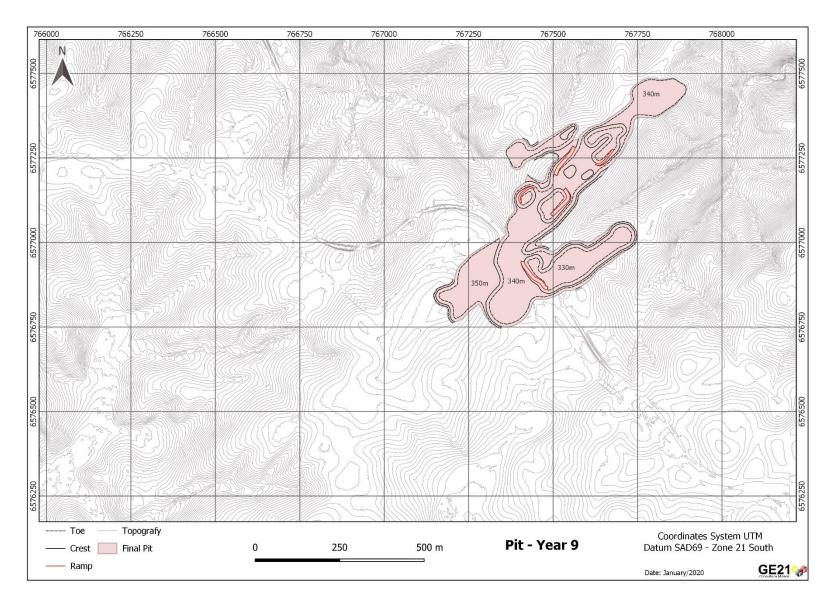


Figure 18 – Year 9





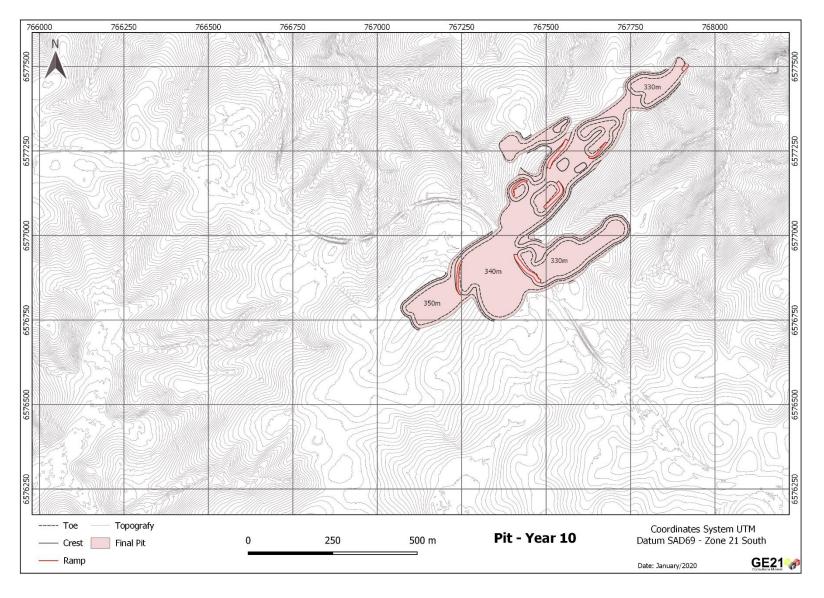


Figure 19 – Year 10





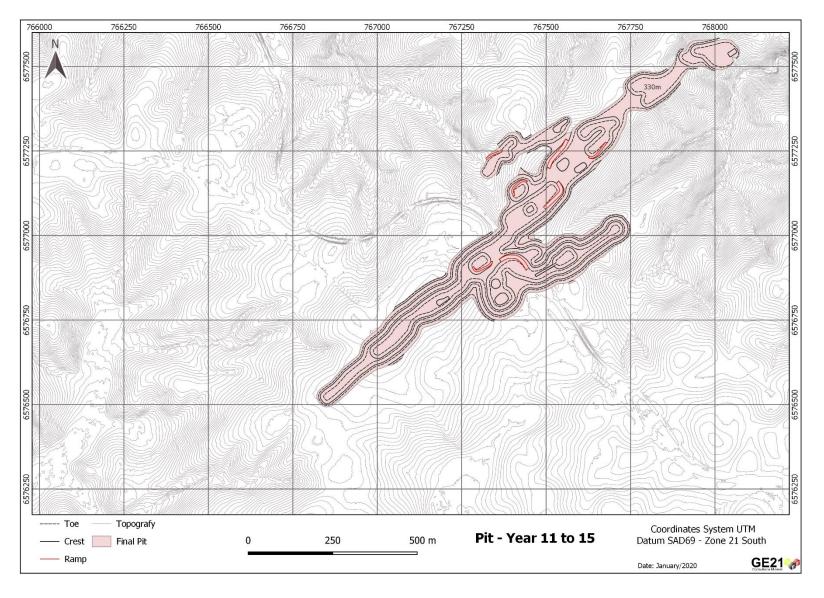


Figure 20 – Year 15





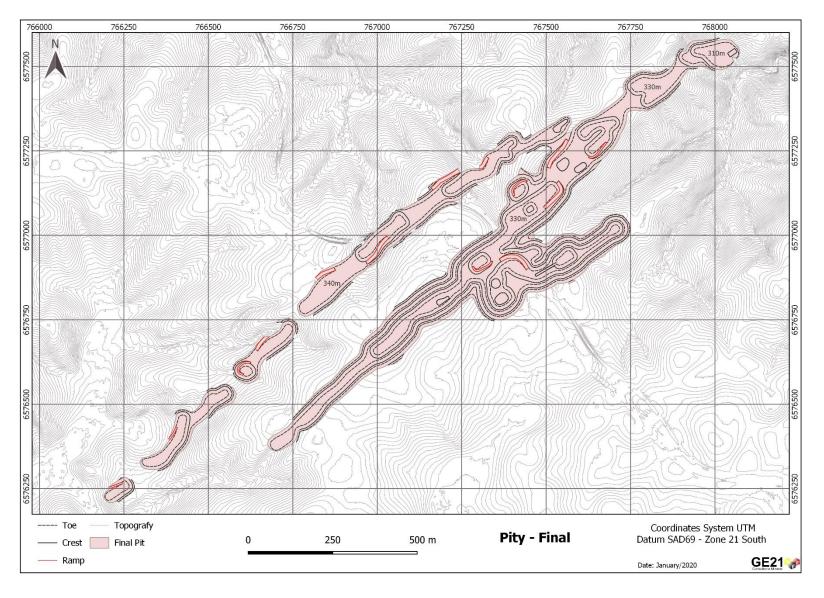


Figure 21 – Final





#### 9.6 Mine Fleet Sizing

Mine equipment will be provided by the contractor in the first 3 years, in year 4, all mine equipment will be purchased by the company. The mining equipment are based on a small-scale projection to meet the selectivity requirements of the proposed mining. A CAT 330 hydraulic excavator, or similar, equipped with a bucket with a volume of 2.0m³ was selected, as well as Scania trucks, or similar, with 10m³ of capacity.

GE21 has estimated the required yearly mine fleet to achieve the mine schedule and the results are shown at Figure 22 to Figure 23 below.

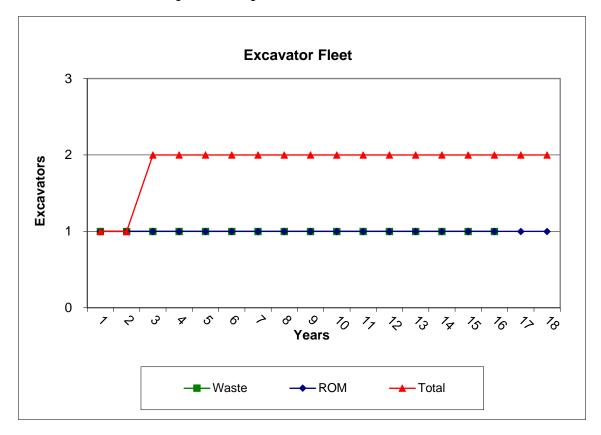


Figure 22 - Excavator Fleet Requirement per Year





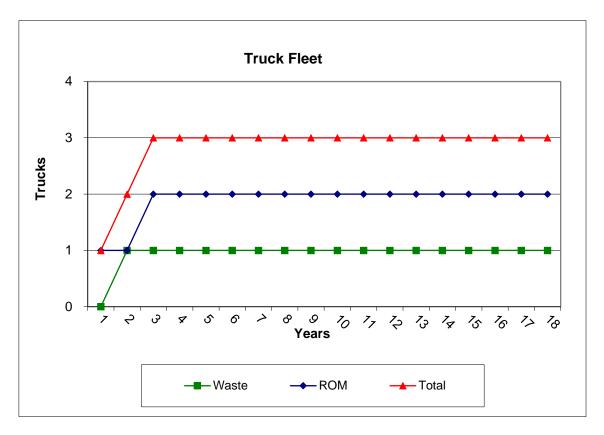


Figure 23 – Truck Fleet Requirement per Year

### 9.7 Mine Layout

The Figure 24 presents the Três Estradas Project Site Layout. This layout presents the main structures of the project and were arranged based on the following assumptions:

- Minimized haulage distance between Mine / Plant and Mine;
- Final Pit, Waste dump, Plant and access layout
- Honoured the Preliminary License (LP) limits





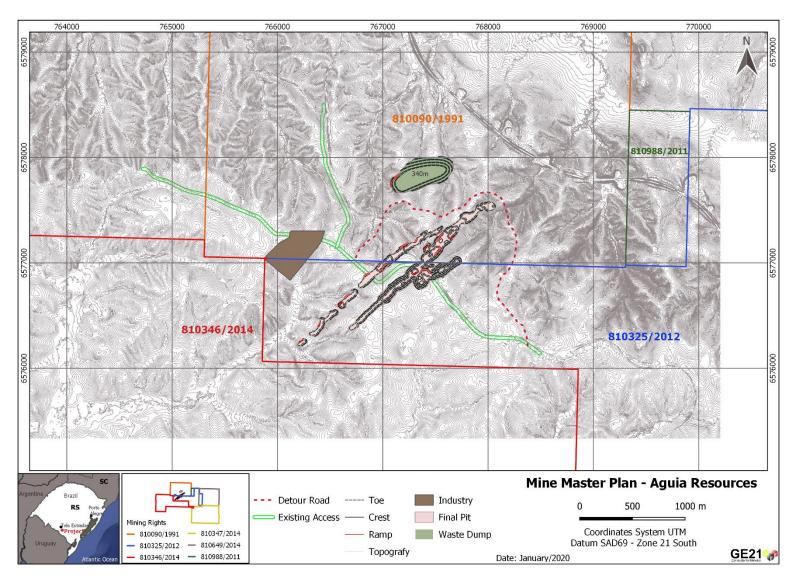


Figure 24 – Três Estradas Project Layout





#### 10 RECOVERY METHODS

The ROM will be transported by 10m³ trucks from the mine to the stockpile area. The ROM will be reclaimed from the stockpile with a front-end loader and a truck to feed the processing plant.

Considering the production of a DANF product during the Project Phase 1 the facility will consist of simple processing plant with the following flow:

- The transported material is dumped into a vibrating feeder with capacity of 120 tph
- Crushing circuit Consisting of a primary impact crusher, hopper, and conveyance to mills
- Milling circuit Consisting of 4 hammer mills in parallel, hoppers and conveyance to the warehouse

In Table 14 are showed the plant equipment and Figure 25 – Process Flowsheet the simplified process flowsheet.

Table 14 - Plant Equipment's

Item	Units
Conveyor Belt (30"X 18MTS) C/P	1
Conveyor Belt (30"X 6MTS) S/P	1
Conveyor Belt (30"X 33MTS) C/P	1
Conveyor Belt (30"X 11MTS) C/P	1
Trip Car Unit Transportation	2
Trip Car	2
Impact Crusher	1
Vibrating Feeder	1
Hammer Mill	4
Steel Structure	1

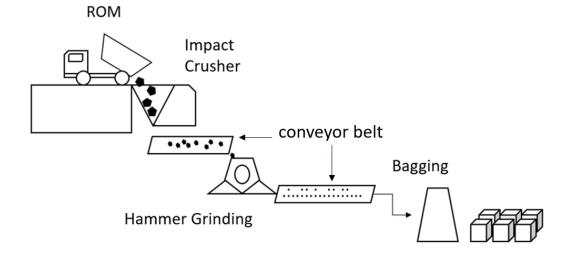


Figure 25 - Process Flowsheet





#### 11 CAPEX and OPEX

The costs for the project include the initial capital cost (Initial CAPEX) and the operational cost (OPEX). All costs are expressed in Australian Dollars and an exchange rate used is AUD \$1.00 = R\$2.85. The CAPEX are presented in the Table 15 and OPEX in the Table 16

The capital costs cover the following major Cost Centres:

- Mine Equipment;
- Infrastructure;
- Processing Plant;
- Environmental and Permits;
- Others.

Table 15 - Summarized Project CAPEX

Item	Value AUD\$(Mi)
Mine Equipment (year 3)	1.26
Infrastructure (buildings, security facilities, power)	3.89
Processing Plant	1.88
Environmental and permits	0.26
Others	2.43
Contingency (9%)	0.85
Total	10.57

The CAPEX and OPEX were estimated through a combination of experience and familiarity with similar mining projects in the region, as well as the use of industry guidelines and databases.

The average annual operating cost for Três Estradas Phosphate Project – Phase 1 is estimated to be AUD 11.87/t of DANF.

The OPEX costs presented in Table 16 were estimated according to the values used in similar project operations.

**Table 16 - Mine OPEX Estimation** 

Item	Units	Value
Mine (Loading and transportation)	AUD\$/t mined	2.32
Plant	AUD\$/t ROM	4.81
Sales Costs	(AUD/t DANF)	3.34

Aguia Resources; Três Estradas Project; Lavras do Sul; RS, Brasil Scoping Study - Memorandum - February 11,2020





#### 12 ECONOMIC ANALYSIS

#### 12.1 Taxes

Table 17 below summarizes the taxes that are considered in this project economic evaluation.

Table 17 - Taxes

Tax Rates					
Item	%				
IRPJ(15% until R\$ 240.000,00 of EBITDA)	15				
IRPJ (25 % over R\$ 240.000,00 of EBITDA)	25				
CSLL(9% of EBITDA)	9				
CFEM (2% of gross revenue)	2				

The tax due for the Project was estimated taking into consideration the existing tax laws applied to revenues forecasted for the project.

• CFEM – Financial Compensation for the Exploitation of Mineral Resources

Financial Compensation for the Exploration of Mineral Resources (CFEM) is the consideration paid to the Government of Brazil for the extraction and economic exploration of Brazilian mineral resources.

CFEM focuses on net sales of the raw mineral product, or on the intermediate cost of production when the mineral product is consumed or transformed in an industrial process

The CFEM rate for this project is 2.0%.

• IR – Income Tax:

A tax rate of 25% is applied to pre-tax profit but this value has a 75% discount due to the tax incentive offered by Sudam (Superintendência do Desenvolvimento da Amazônia).

Social Contribution:

The social contribution tax is 9% calculated based on Real Profit.

#### 12.2 Discounted Cash Flow

A Discounted Cash Flow – DCF – base case scenario was developed to assess the project based on economic-financial parameters, on the results of the mine scheduling and on the Sustaining CAPEX and OPEX estimate.

The Project base case estimates a Net Present Value of AUD\$ 69.3 million, at a Discount Rate of 8% per year post tax, as presented in Table 18 and Table 19.





#### **Table 18 - Annual Cash Flow**

						Disco	unted Cash	Flow												
Period	-1	0	1	2	3	4	5	6	7	8	9	10	11	12	13	14	15	16	17	Total
Year	2020	2021	2022	2023	2024	2025	2026	2027	2028	2029	2030	2031	2032	2033	2034	2035	2036	2037	2038	iotai
Mine		79.6	219	370	541	454	480	442	503	521	514	483	483	483	483	483	431	431	461	7 783
ROM (kt)	-	50.0	96.0	200.3	303.9	304.4	318.7	279.5	302.2	331.3	335.6	333.4	333.4	333.4	333.4	333.4	313.0	313.0	287.3	5 102
ROM Grade (%)	-	9.50	9.50	9.29	10.10	9.58	9.65	9.47	9.69	9.90	9.76	9.41	9.41	9.41	9.41	9.41	5.04	5.04	5.04	8.76
Stock Formation(Kt)	-	-	59.3	78.8	82.0	-	-	-	30.3	-	-	-	-	-	-	-	-	-	-	250.4
Stock Recovery (Kt)	-	-	-	59.3	62.6	-	-	-	-	-	-	-	-	-	-	-	-	-	128.5	250.4
Waste(t)	-	20.1	63.3	90.8	155.4	149.3	161.5	162.8	170.8	190.1	178.7	149.5	149.5	149.5	149.5	149.5	118.1	118.1	174.1	2 500
Feed Plant (kt)	-	50.0	96.0	200.3	303.9	304.4	318.7	279.5	302.2	331.3	335.6	333.4	333.4	333.4	333.4	333.4	313.0	313.0	287.3	5 102
Mass Recovery (%)	-	95.0	95.0	95.0	95.0	95.0	95.0	95.0	95.0	95.0	95.0	95.0	95.0	95.0	95.0	95.0	95.0	95.0	95.0	
P2O5 DANF. @9% (kt)		47.5	91.2	190.3	288.7	289.2	302.8	265.5	287.1	314.8	318.8	316.7	316.7	316.7	316.7	316.7	297.4	297.4	281.5	4 855.4
P2O5 DANF Sell Price (AUD/t conc)		72.0	72.0	72.0	72.0	72.0	72.0	72.0	72.0	72.0	72.0	72.0	72.0	72.0	72.0	72.0	43.2	43.2	43.2	67.2
OPEX (AUD\$ x1000)		(571.6)	(1 237)	(2 255)	(3 397)	(3 548)	(3 678)	(3 358)	(3 510)	(3 751)	(3 855)	(3 831)	(3 829)	(3 829)	(3 829)	(3 829)	(3 213)	(3 151)	(2 941)	(57 613)
Mine	-	(227.6)	(576)	(877)	(941)	(1 089)	(1 103)	(1 100)	(1 069)	(1 074)	(1 144)	(1 138)	(1 136)	(1 136)	(1 136)	(1 136)	(1 112)	(1 050)	(994)	(18 036)
Loading and tranportation - Total AUD\$x1000	-	(227.6)	(532)	(774)	(833)	(1 089)	(1 103)	(1 100)	(1 046)	(1 074)	(1 144)	(1 138)	(1 136)	(1 136)	(1 136)	(1 136)	(1 112)	(1 050)	(897)	(17 660)
Stock Formation AUD\$	-	` - '	(44)	(59)	(61)	` - ′	` - '	` - '	(23)	` - '	` - '	'	` - '	'	` - '	` - '	` - '	` - '	`- '	(188)
Stock Recovery AUD\$	-	-	- 1	(44)	(47)	-	-	-	- '	-	-	-	-	-	-	-	-	-	(96)	(188)
Process	-	(173)	(332)	(693)	(1 416)	(1 418)	(1 485)	(1 303)	(1 408)	(1 544)	(1 564)	(1 553)	(1 553)	(1 553)	(1 553)	(1 553)	(1 459)	(1 459)	(1 339)	(23 360)
Process Cost- Phosphate Rock AUD\$x1000	-	(173.0)	(332.2)	(693.0)	(1 416.0)	(1 418.4)	(1 485.2)	(1 302.5)	(1 408.1)	(1 544.0)	(1 563.7)	(1 553.5)	(1 553.5)	(1 553.5)	(1 553.5)	(1 553.5)	(1 458.6)	(1 458.6)	(1 338.9)	(23 360)
G&A (AUD\$x1000)	-	(171)	(328)	(685)	(1 039)	(1 041)	(1 090)	(956)	(1 033)	(1 133)	(1 148)	(1 140)	(1 140)	(1 140)	(1 140)	(1 140)	(642)	(642)	(608)	(16 218)
Gross Revenue (AUD\$ x1000)		3 420	6 568	13 699	20 784	20 820	21 800	19 119	20 669	22 662	22 953	22 802	22 802	22 802	22 802	22 802	12 846	12 846	12 161	324 356
EBITDA (AUD\$ x1000)	-	2 848	5 331	11 444	17 387	17 271	18 121	15 760	17 159	18 912	19 097	18 971	18 973	18 973	18 973	18 973	9 633	9 695	9 220	266 743
Depreciation (AUD\$ x1000)	-	(1 154)	(1 154)	(1 154)	(1 393)	(1 393)	(239)	(239)	(239)	-	(108)	(108)	(108)	(108)	(108)	-	(108)	(108)	(108)	(7 833)
EBIT (US\$ x1000)	-	1 694	4 177	10 290	15 994	15 878	17 882	15 521	16 919	18 912	18 989	18 863	18 865	18 865	18 865	18 973	9 524	9 586	9 112	258 910
IRPJ (15% de R\$ 240 000/ano do EBIT)	-	(13)	(13)	(13)	(13)	(13)	(13)	(13)	(13)	(13)	(13)	(13)	(13)	(13)	(13)	(13)	(13)	(13)	(13)	(227)
AIR (25% sobre Exc R\$ 0.24 mi/ano do EBIT)	_	(403)	(1 023)	(2 551)	(3 977)	(3 948)	(4 449)	(3 859)	(4 209)	(4 707)	(4 726)	(4 695)	(4 695)	(4 695)	(4 695)	(4 722)	(2 360)	(2 376)	(2 257)	(64 349)
CSLL (9% do EBIT)	_	(152)	(376)	(926)	(1 439)	(1 429)	(1 609)	(1 397)	(1 523)	(1 702)	(1 709)	(1 698)	(1 698)	(1 698)	(1 698)	(1 708)	(857)	(863)	(820)	(23 302)
0022 (0% 40 2511)		(102)	(0.0)	(020)	(1.100)	(20)	(1 000)	(1 001)	(. 020)	()	( )	(1 000)	(1 000)	(1.000)	(1 000)	(1.700)	(00.)	(000)	(020)	(20 002)
CFEM (2% sobre Receita Bruta)	_	(68)	(131)	(274)	(416)	(416)	(436)	(382)	(413)	(453)	(459)	(456)	(456)	(456)	(456)	(456)	(257)	(257)	(243)	(6 487)
Free Operating Cash Flow (AUD\$ x1000)	-	1 058	2 634	6 526	10 149	10 071	11 375	9 870	10 762	12 037	12 082	12 002	12 003	12 003	12 003	12 075	6 038	6 079	5 779	164 545
Free Operating Cash Flow (AUD\$ x1000)	_	1 058	2 634	6 526	10 149	10 071	11 375	9 870	10 762	12 037	12 082	12 002	12 003	12 003	12 003	12 075	6 038	6 079	5 779	164 545
CAPEX (AUD\$ x1000)	(9 306)	(40)		(1 260)			-			(570)	-	-		-	-	(570)	-	-	-	(11 746)
Mine	-	-	-	(1 260)	-	-	-	-		(570)	-	-	-		-	(570)		-	-	(2 400)
Plant	(1 880)	_	- 1	-	-	-	-	-		- '	-	-	-	_	_	-	_	-	-	(1 880)
Environment	(260)	_	-	_	-	-	-	-	-	-	-	-	-	-	-	-	-	-	-	(260)
Infra	(3 890)	_	-	-	-	-	-	-	-	-	-	-	-	-	-	-		-	-	(3 890)
Others	(2 430)	_	-	_	_	-	-	-			-	-	_	_	_	_	_	-	-	(2 430)
Working Capital	(2 100)	(40)	-	_	_	-	-	-			-	-	_	_	_	_	_	-	-	(40)
Contigency	(846)	- (10)	-	_	-	-	- 1	-	-	-	-	-	-	-	-	-	-	-	-	(846.0)
Cash Flow (AUD\$ x1000)	(9 306)	1 018	2 634	5 266	10 149	10 071	11 375	9 870	10 762	11 467	12 082	12 002	12 003	12 003	12 003	11 505	6 038	6 079	5 779	152 799
NPV (AUD\$ x1000)	69 355	WACC (%)		0 200				0 0.0								000	- 0 000	- 0.0.0		102100





**Table 19: Discounted Cash Flow Result** 

CAPEX (AUD\$ M)	10.57
NPV (AUD\$ M)@8%	69.3
IRR (%)	51
Payback time (years)	3.3

#### 12.3 Sensitivity Analysis

A sensitivity analysis was undertaken to evaluate the impact of the resulting economic indicators for the following attributes, within the cash flow:

- WACC
- Sell price
- Mine OPEX
- Plant OPEX.

The WACC, OPEX, NPV, was evaluated by varying its value from -15% to +15%. Figure 26 shows the sensitivity analysis developed by GE21.

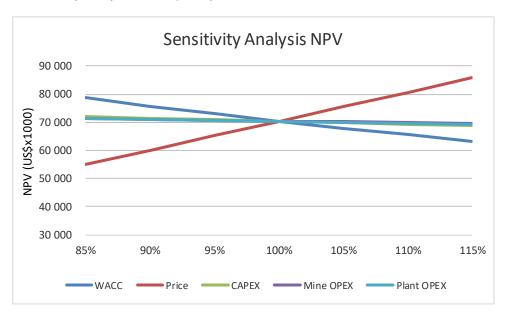


Figure 26 - NPV Sensitivity Diagram

GE21 concluded based on in Sensitivity Analysis that project profitability is most affected by the concentrate price and WACC.





#### 13 CONCLUSION AND RECOMMENDATION

Mineral Resource classification of Três Estradas Project was performed by Millcreek Mining Group March 13, 2018, as verified by GE21 on NI43-101 Technical Report format titled "Três Estradas Phosphate Project, Rio Grande do Sul, Brazil dated on April 4,2018. GE21 received data related to the mineral resource estimates and verified that there are no flaws in the mineral resources model. GE21 agrees with Mineral Resource classification from Millcreek.

According to Millcreek Mining Group results from quality assurance and quality control of analyses program is considered inside acceptance limits for the purpose of Mineral Resource classification. GE21 evaluated the procedures and results related to QA/QC during the site visit. GE21 did not detect flaws or inconsistencies in the QA/QC procedures. Results are inside acceptance limits for mineral industry.

The Mineral Resource identifies 83.21 Mt of Measured and Indicated material with an average grade of  $4.11\%~P_2O_5$  using a minimum cut-off of  $3.0\%~P_2O_5$ . The estimate also identifies 21.85Mt of Inferred material with an average grade of  $3.67\%~P_2O_5$ . By classification, 79% of the resources contained within the mineable resource pit shell are Measured and Indicated with the remaining 21% of the resource classified as Inferred resource.

This Scoping Study presents the Project's technical and economic viability potential to produce DANF. According to economic analysis, the project's NPV was AUD \$ 69.3 million @WACC of 8% and an internal rate of return of 51%.

The result of the Scoping Study referred to in this report is preliminary in nature, is based on low-level technical and economic assessments, and is insufficient to support estimation of Ore Reserves or to provide assurance of an economic development case at this stage, or to provide certainty that the conclusions of the Scoping Study will be realised

GE21 recommends continuing this study with the preparation of a Pre-Feasibility Study in accordance with 2012 JORC or the CIM NI43.101 definitions

#### 14 REFERENCES

**Millcreek Mining Group** - April 4, 2018 - Três Estradas Phosphate Project, Rio Grande do Sul, Brazil

**Walm Engenharia**, Geomechanical Modeling And Slope Designing Of The Fosfato Três Estradas Project - Aguia Resources, English Summary Of The Report Wbh115-16-Agui-Rte-0002\_Rev\_A

TRÊS ESTRADAS PHOSPHATE PROJECT - AGUIA RESOURCES LTD.

### **JORC Code, 2012 Edition – Table 1 report template**

Aguia Resources Ltd.. (Aguia) in December 2019 contracted GE21 Consultoria Ltda (GE21) to prepare a Scoping Study of Mineable Resource of the Três Estradas Phosphate Project (Três Estradas Project that in compliant with JORC Code (2012)

Mineral Resource classification of Três Estradas Project was performed by Millcreek Mining Group March 13, 2018, as verified by GE21 on NI43-101 Technical Report format named "Três Estradas Phosphate Project, Rio Grande do Sul, Brazil dated on April 4,2018. GE21 received data related to the mineral resource certification and verified that there are no flaws in the mineral resources model. GE21 agrees with Mineral Resource classification from Millcreek.

The Company's mineral property is considered to represent an Advanced Exploration Project which is inherently speculative in nature. The property is also considered to be sufficiently prospective in general, subject to varying exploration risk degrees.

TRÊS ESTRADAS PHOSPHATE PROJECT – AGUIA RESOURCES LTD.

# Section 1 Sampling techniques and data (criteria in this group apply to all succeeding groups)

Criteria	JORC Code Explanation	Commentary
Sampling techniques	Nature and quality of sampling (eg cut channels, random chips, or specific specialised industry standard measurement tools appropriate to the minerals under investigation, such as down hole gamma sondes, or handheld XRF instruments, etc). These examples should not be taken as limiting the broad meaning of sampling.	<ul> <li>In the Três Estradas Project area procedures for soil sampling, rock chip samples and drilling samples (auger drilling, reverse circulation and diamond drilling) were compliant with mineral industry standards.</li> <li>Samples were sent to laboratories that are commercial fee-for-service testing facilities and are independent of Aguia</li> </ul>
	Include reference to measures taken to ensure sample representivity and the appropriate calibration of any measurement tools or systems used.  Aspects of the determination of mineralisation that are Material to the Public Report. In cases where 'industry standard' work has been done this would be relatively simple (eg 'reverse circulation drilling was used to obtain 1 m samples from which 3 kg was pulverised to produce a 30 g charge for fire assay'). In other cases more explanation may be required, such as where there is coarse gold that has inherent sampling problems.  Unusual commodities or	<ul> <li>Aguia has followed standard practices in their geochemical surveys, core, RC and auger drilling programs. They have followed a set of standard procedures in collecting cuttings and core samples, logging and data acquisition for the project. Their procedures are well documented and meet generally recognized industry standards and practices.</li> <li>All core logging is completed by Aguia geologists and directly entered into a comprehensive database program. Aguia's geologists are responsible for identifying and marking core intervals for sampling. Sample intervals range in length from 0.15m to 6.20m with 90% of all core samples falling within the range of 0.8m to 1.2m. Digital and hard copies of all sampling and shipment documentation are stored in the project office at Lavras do Sul. Documentation includes geological logs, core photographs, core recovery records, portable XRF readings and down-hole surveys.</li> </ul>

Criteria	JORC Code Explanation	Commentary
Drilling techniques	mineralisation types (eg submarine nodules) may warrant disclosure of detailed information.  • Drill type (eg. core, reverse circulation, open-hole hammer, rotary air blast, auger, Bangka etc.) and details (eg. core diameter, triple or standard tube, depth of diamond tails, face-sampling bit or other type, whether core is oriented and if so, by what method, etc.).	<ul> <li>Aguia has completed five drilling campaigns on the Tres Estradas area between 2011 and 2017. Drilling has included 139 core holes (20,509.5m), 244 reverse circulation (RC) holes (7,800.0m) and 487 auger holes (2,481.65m).</li> <li>All core holes were drilled using wireline coring methods. HQ size (63.5mm diameter core) core tools were used for drilling through weathered material and NQ size (47.6mm diameter core) tools were used for drilling through fresh rock. Core recovery has exceeded 90% in 97% of all core holes. RC drilling was used to complete 244 holes with a cumulative length of 7,800.0m. All RC holes were drilled vertically (-90°) using 140mm button hammer bit. Holes were primarily drilled dry.</li> </ul>
Drill sample recovery	<ul> <li>Whether core and chip sample recoveries have been properly recorded and results assessed.</li> <li>Measures taken to maximise sample recovery and ensure representative nature of the samples.</li> <li>Whether a relationship exists between sample recovery and grade and whether sample bias may have occurred due to preferential loss/gain of fine/coarse material.</li> </ul>	<ul> <li>Digital and hard copies of all sampling and shipment documentation are stored in the project office at Lavras do Sul. Documentation includes geological logs, core photographs and core recovery records.</li> <li>Aguia has followed standard practices in their core, RC, and auger drilling programs. They have followed a set of standard procedures in collecting cuttings and core samples, logging, and data acquisition for the project. Their procedures are well documented and meet generally recognized industry standards and practices. Millcreek considers the exploration data collected by Aguia to be of sufficient quality to support mineral resource evaluation.</li> <li>There was no investigation about relationship between sample recovery and grade.</li> </ul>
Logging	Whether core and chip samples have been logged to a level of detail to support appropriate Mineral Resource estimation, mining studies and metallurgical studies.	Digital and hard copies of all sampling and shipment documentation are stored in the project office at Lavras do Sul. Documentation includes geological logs, core photographs, core recovery records, portable XRF readings and down-hole surveys. Detailed geological logs are completed for every core hole using an appropriate logging form. Sampling intervals in the amphibolite and the carbonatite are typically targeted for a 1.0m length but may fall within a range of 0.50m to 1.50m. Samples in the unmineralized gneiss host rock may have considerably longer lengths of up to 6.2m.

Criteria	JORC Code Explanation	Commentary
	<ul> <li>Whether logging is qualitative or quantitative in nature. Core (or costean, channel etc.) photography.</li> </ul>	The logging is qualitative in nature. A photographic record is maintained for all core boxes with each photograph recording three boxes;
	The total length and percentage of the relevant intersections logged.	100% diamond drillholes was logged. The portable XRF is used for RC Drilling samples to screen samples for further testing at the analytical laboratory.
Sub-sampling techniques and sample preparation	If core, whether cut or sawn and whether quarter, half or all core taken.	Fresh core is split lengthwise using a core saw. Samples are systematically taken using the right half of the core, returning the left half of the core to the core box for archival storage.
	If non-core, whether riffled, tube sampled, rotary split etc. and whether sampled wet or dry.	Dry RC samples are split using a Jones riffle splitter
	<ul> <li>For all sample types, the nature, quality and appropriateness of the sample preparation technique.</li> </ul>	The ALS laboratory in Vespasiano is primarily an intake and preparation facility. Samples are crushed and pulverized into rejects and pulps.
	Quality control procedures adopted for all sub-sampling stages to maximise representivity of samples.	Lab management system is consistent with ISO 9001:2008 requirements for sampling preparation.
	<ul> <li>Measures taken to ensure that the sampling is representative of the in-situ material collected.</li> </ul>	90% of all core samples falling within the range of 0.8m to 1.2m.
Sub-sampling techniques and sample preparation	Whether sample sizes are appropriate to the grainsize of the material being sampled.	Sampling intervals in the amphibolite and the carbonatite are typically targeted for a 1.0m length but may fall within a range of 0.50m to 1.50m. Samples in the unmineralized gneiss host rock may have considerably longer lengths of up to 6.2m
Quality of assay data and laboratory tests	The nature, quality and appropriateness of the assaying and laboratory procedures used and whether the technique is considered partial or total.	Chemical analyses were conducted in the laboratories ALS laboratory and SGS Geosol, both labs located in Vespasiano-MG. Sample pulps from the Reverse Circulation and Diamond Drill programs are assayed by X-Ray fluorescence for the following elements and oxides: The assaying regime is the standard for the determination of phosphate mineralizations. The technique is considered to be total.

Criteria	JORC Code Explanation	Commentary
	For geophysical tools, spectrometers, handheld XRF instruments, etc, the parameters used in determining the analysis including instrument make and model, reading times, calibrations factors applied and their derivation, etc.	The portable XRF is used for Drilling samples to screen samples for further testing at the analytical laboratory
	<ul> <li>Nature of quality control procedures adopted (eg. standards, blanks, duplicates, external laboratory checks) and whether acceptable levels of accuracy (ie. lack of bias) and precision have been established.</li> </ul>	<ul> <li>For quality assurance and quality control of analyses (QA/QC), ÁguiaAguia uses a combination of reference samples, blanks, duplicate samples and umpire check assays. ÁguiaAguia follows a protocol for accepting/refusing each batch of assays returned from the analytical laboratory. Reference, blanks and duplicate samples were inserted into the stream of drill samples such that one in 20 samples was a reference sample, one in every 30 samples was a blank sample, and one in every 30 samples was a duplicate sample.</li> </ul>
Verification of sampling and assaying	<ul> <li>The verification of significant intersections by either independent or alternative company personnel.</li> <li>The use of twinned holes.</li> <li>Documentation of primary data, data entry procedures, data verification, data storage (physical and electronic) protocols.</li> <li>Discuss any adjustment to assay data.</li> </ul>	<ul> <li>In 2012, SRK Consulting (Canada) Inc., was engaged by Aguia to prepare a geological model and mineral resource estimate for the project, in accordance with the JORC code. The results of additional drilling were incorporated in an updated resource estimate released by Aguia in January, 2013. In early 2016, Millcreek was engaged by Aguia to complete a new PEA for the Tres Estradas Phosphate Project. In accordance with accepted standards and best-practises for certification of resources, Millcreek personnel have completed two site visits to the Tres Estradas Phosphate Project. The first site visit took place between March 17, 2016 and March 19, 2016.</li> <li>Twin holes were not performed in Tres Estradas Project.</li> <li>Digital and hard copies of all sampling and shipment documentation are stored in the project office at Lavras do Sul. Documentation includes geological logs, core photographs, core recovery records, portable XRF readings and down-hole surveys.</li> <li>There were no adjustments on assay data.</li> </ul>
Location of data points	Accuracy and quality of surveys used to locate drill holes (collar and down-hole surveys), trenches, mine workings and other locations used in Mineral Resource estimation.	<ul> <li>All drill collars are surveyed using differential GPS both before and after drill hole completion.         Três Estradas, down hole surveys were completed on core holes using a Maxibore II down-hole survey tool. Readings are collected on three-meter intervals.     </li> </ul>

Criteria	JORC Code Explanation	Commentary
	Specification of the grid system used.	<ul> <li>Coordinates are recorded in Universal Transverse Mercator (UTM) using the SAD69 Datum, Zone 21S.</li> </ul>
	Quality and adequacy of topographic control.	Differential GPS is considered a precise topographic survey methodology.
Data spacing and distribution	Data spacing for reporting of Exploration Results.	Diamonds drillholes and RC drillholes were arranged in a regular grid varying from 25 x 50m to 100 x 50m grid.
Data spacing and distribution	Whether the data spacing and distribution is sufficient to establish the degree of geological and grade continuity appropriate for the Mineral Resource and Ore Reserve estimation procedure(s) and classifications applied.	Millcreek considers the exploration data collected by Aguia to be of sufficient quality to support mineral resource evaluation.
	Whether sample compositing has been applied.	Sample compositing was applied.
Orientation of data in relation to geological structure	Whether the orientation of sampling achieves unbiased sampling of possible structures and the extent to which this is known, considering the deposit type	<ul> <li>In general terms, the geological unit contacts are sub-vertical and the holes are dipping 60°.         Intercepts were produced at 45° average angle which isn't the best condition, but it's considered acceptable for mineral resource estimate purpose.     </li> </ul>
	If the relationship between the drilling orientation and the orientation of key mineralised structures is considered to have introduced a sampling bias, this should be assessed and reported if material.	The relationship between the drilling orientation and the orientation of key mineralized structures don't indicate necessarily sampling bias.
Sample Security	The measures taken to ensure sample security.	The core and chips were transported by the company's personnel from the drill site to the core storage facilities. Drill boxes are labelled with hole number and depth interval and the core is photographed prior to logging.

### 11th February 2020

# INDEPENDENT TECHNICAL REPORT ON EXPLORATION AND MINERAL RESOURCE ESTIMATE

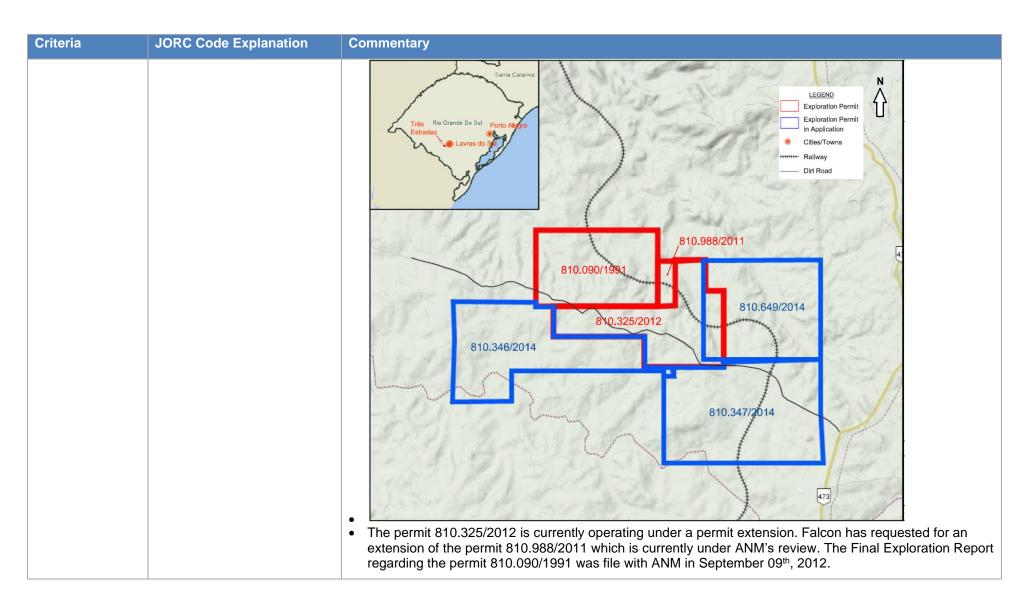
Criteria	JORC Code Explanation	Commentary
Audits or reviews	The results of any audits or reviews of sampling techniques and data.	<ul> <li>In 2012, SRK Consulting (Canada) Inc., was engaged by Aguia to prepare a geological model and mineral resource estimate for the project, in accordance with the JORC code. In early 2016, Millcreek was engaged by Aguia to complete a new PEA for the Tres Estradas. Phosphate Project. Audits and reviews of sampling techniques were performed in these works.</li> </ul>

TRÊS ESTRADAS PHOSPHATE PROJECT – AGUIA RESOURCES LTD.

### **Section 2 Reporting of Exploration Results**

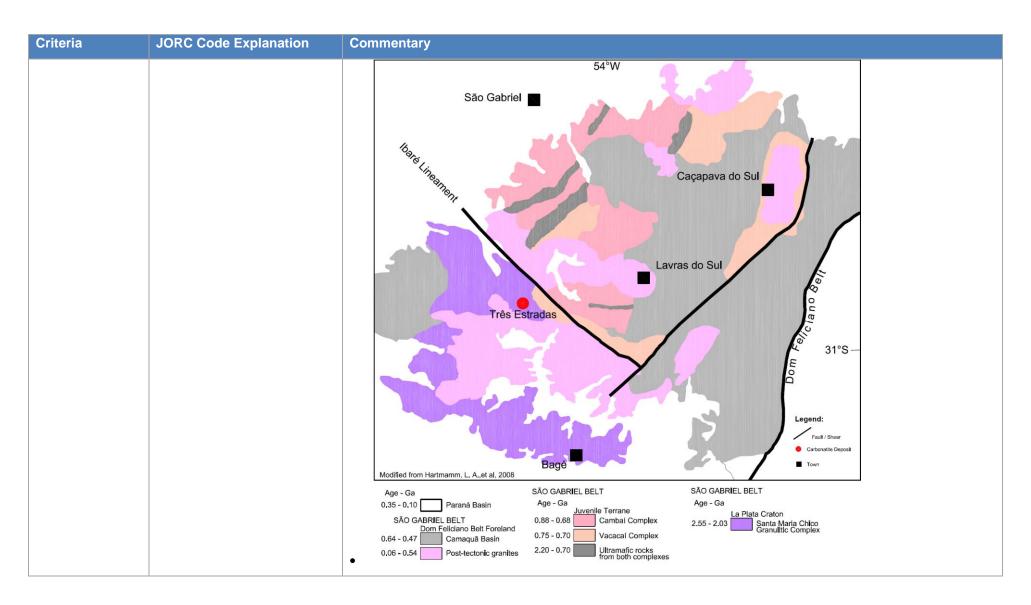
(criteria listed in the preceding group apply also to this group)

Criteria	JORC Code Explanation	Commentary								
and land tenure status	<ul> <li>Type, reference name/number, location and ownership including agreements or material issues with third parties such as joint ventures, partnerships, overriding royalties, native title interests, historical sites, wilderness or national park and environmental settings.</li> <li>The security of the tenure held at the time of reporting along with any known impediments to obtaining a licence to operate in the area.</li> </ul>	<ul> <li>The three mineral rights combined cover a total area of 2,075.34ha. Aguia holds 100% interest in the three mineral rights permits covering the Tres Estradas Phosphate Project area.</li> </ul>								
		ANM Permit	Issuing Date	Period	Expiry Date	Area (ha)	Status	Municipality/State	Title Holder	
		810.090/1991	8/16/2010	2	8/16/2012	1,000.00	Final Report Presented	Lavras do Sul/RS	Aguia Fertilizantes S.A.	
		810.325/2012	5/03/2017	3	5/03/2020	900.95	Permit Extension	Lavras do Sul/RS	Aguia Fertilizantes S.A.	
		810.988/2011	4/15/2015	3	4/15/2018	84.39	Extension Submitted	Lavras do Sul/RS	Falcon Petróleo S.A.	
					Total Area	2,075.34				
		•								

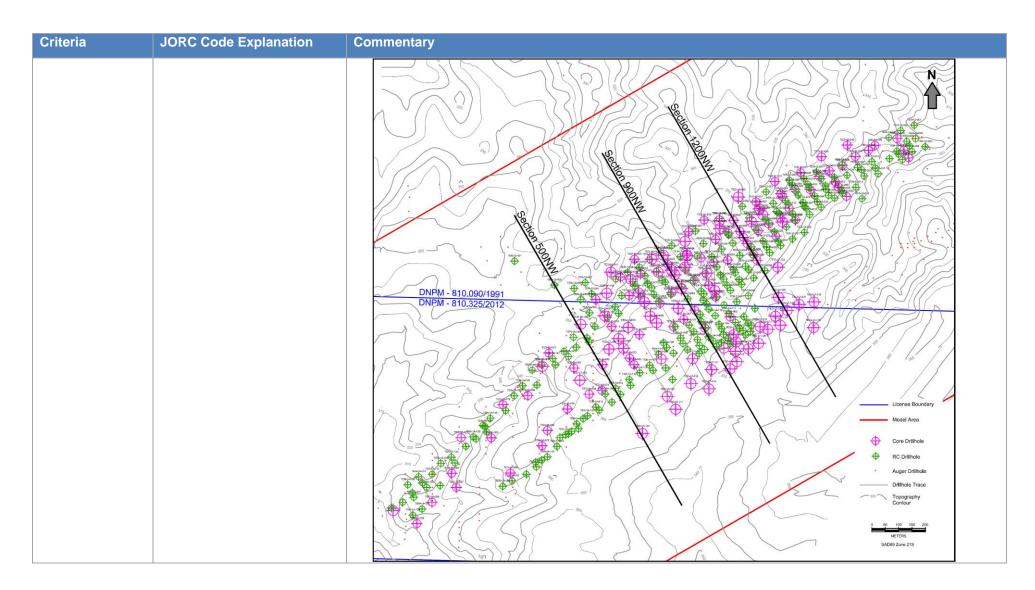


Criteria	JORC Code Explanation	Commentary
Exploration done by other parties	Acknowledgment and appraisal of exploration by other parties.	<ul> <li>Lavras do Sul was originally developed in the 1880's as a gold mining camp on the Camaquã of Lavras River. In 1959, more detailed studies were organized by the ANM, which were followed in the 1970s by major survey and sampling programs of all mineral occurrences by the Companhia de Pesquisa e Recursos Minerais (CPRM – The Geological Survey of Brazil). In recent years there have been renewed exploration activities for gold and base metals in the region by Companhia Brasileira do Cobre (CBC), Amarillo Mining, Companhia Riograndense de Mineração (CRM) and Votorantim Metais Zinco SA.</li> <li>Phosphate mineralization was first observed at Três Estradas in a gold exploration program being conducted jointly by Santa Elina and CBC. Santa Elina was prospecting for gold in ANM #810.090/1991, conducting soil, stream sediment and rock geochemistry, ground geophysical surveys (magnetrometry and induced polarization) and a limited drilling program.</li> <li>Exploration results for gold were not encouraging and Santa Elina pulled out of the joint venture with CBC. However, the phosphate chemical analysis from two core boreholes in the ANM #810.090/1991 area yielded results of 6.41% P2O5 from soil and 6.64% P2O5 from core. This information was communicated to CPRM.</li> <li>Following petrographic studies, apatite mineralization occurring in carbonatite was confirmed. In July 2011, CBC entered into a partnership with Aguia Metais Ltda, a subsidiary of Aguia Resources Ltd., to explore and develop phosphate deposits in Rio Grande do Sul State.</li> </ul>

Criteria	JORC Code Explanation	Commentary
Geology	Deposit type, geological setting and style of mineralisation.	<ul> <li>The Três Estradas Phosphate Project is situated in the Santa Maria Chico Granulitic Complex (SMCGC), part of the Taquarembó domain.0 The SMCGC exposes the deepest structural levels within Brazil and may represent the western edge of the Precambrian Rio de la Plata Craton. The Três Estradas deposit consists of an elongated carbonatite intrusion (meta-carbonatite and amphibolite) with a strike of 50° to 60°. The meta-carbonatite and amphibolite form a tightly folded sequence with limbs dipping steeply from 70° to vertical (90°). The surface expression of the intrusion is approximately 2.5 km along strike with a width of approximately 300m. The Late Archean to Early Proterozoic intrusion is intensely recrystallized and metamorphosed to amphibolite assemblages. The carbonatite intrusion is bound mostly by biotite gneiss along with meta-syenite along its northeast and southeast boundaries</li> <li>Phosphate mineralization, occurring as the mineral apatite (Ca5(PO4)3(F,CI,OH)), is the primary mineralization of economic interest at Três Estradas. Apatite is the only phosphate-bearing mineral occurring in the carbonatites. At Três Estradas phosphate mineralization occurs in both fresh and weathered meta-carbonatite and amphibolite. Phosphate also becomes highly enriched as secondary mineralization in the overlying saprolite.</li> </ul>



Criteria	JORC Code Explanation	Commentary
Drill Hole Information	<ul> <li>A summary of all information material to the understanding of the exploration results including a tabulation of the following information for all Material drill holes:</li> <li>easting and northing of the drill hole collar</li> <li>elevation or RL (Reduced Level – elevation above</li> </ul>	Tres Estradas project have 383 drillholes including diamond drillholes and RC drillholes. Tables and map below present the location and average grades by intercept domain type.      Cumulative Assay
		Drilling Count Meters Intervals
		Core Holes 139 20,509.5 16,046
		RC Holes 244 7,800.0 7,800
		Total 383 28,309.5 23,846
	<ul> <li>drill hole collar</li> <li>dip and azimuth of the hole</li> <li>down hole length and interception depth</li> <li>hole length.</li> <li>If the exclusion of this information is justified on the basis that the information is not Material and this exclusion does not detract from the understanding of the report, the Competent Person should clearly explain why this is the case.</li> </ul>	



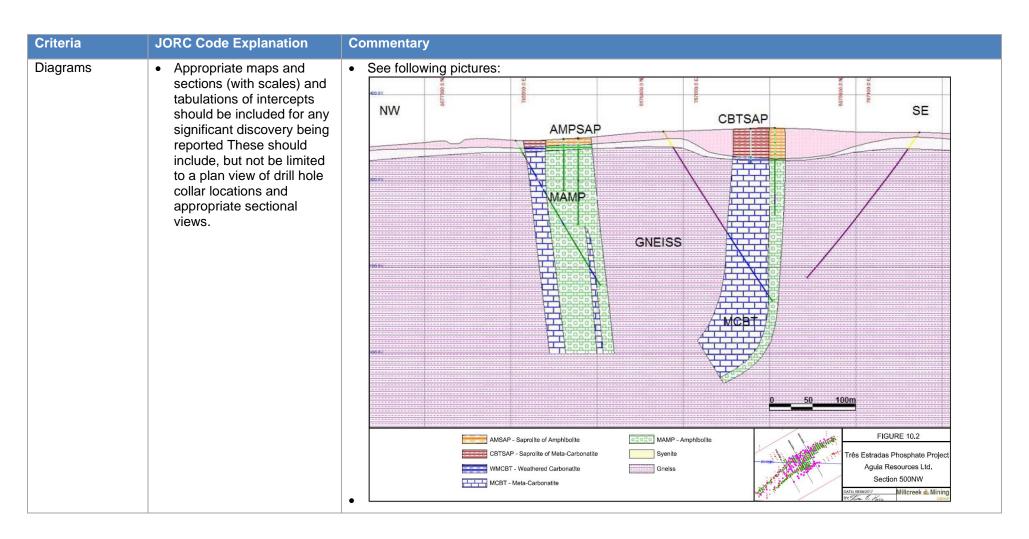
iteria	JORC Code Explanation	Commentary								
		Domain	Rock Code	Stats*	P <sub>2</sub> O <sub>5</sub>	CaO	Al <sub>2</sub> O <sub>3</sub>	Fe <sub>2</sub> O <sub>3</sub>	MgO	SiO <sub>2</sub>
				Average	5.22	10.75	8.44	15.21	7.42	40.67
				Std. Dev.	2.99	4.48	3.18	2.90	3.28	8.87
		AMPSAP	210	Minimum	0.16	0.44	2.24	6.28	0.24	22.60
				Maximum	15.10	24.50	21.20	24.90	14.60	81.30
				Count			44			
				Average	9.67	16.57	5.60	18.45	4.80	31.32
				Std. Dev.	5.29	8.36	3.17	6.66	3.43	11.77
		CBTSAP	110	Minimum	0.00	0.00	0.00	0.00	0.00	0.00
				Maximum	36.90	49.30	19.70	73.40	15.50	96.60
		Count 2122								
				Average	4.49	34.82	2.26	9.02	5.89	13.87
				Std. Dev.	2.08	8.74	2.00	3.75	2.86	8.80
		WMCBT	120	Minimum	0.99	5.17	0.09	2.57	0.76	1.34
				Maximum	19.00	50.90	14.74	39.80	16.60	79.10
				Count			99			
				Average	3.79	34.31	2.10	7.95	7.71	11.94
				Std. Dev.	1.33	7.85	2.12	2.81	3.20	8.65
		MCBT	100	Minimum	0.00	0.00	0.00	0.00	0.00	0.00
				Maximum	19.00	52.40	20.20	67.10	17.50	98.50
				Count	2.24	10.10	87			
				Average	3.81	19.49	6.75	12.60	9.04	33.31
				Std. Dev.	1.55	4.25	1.62	2.57	1.52	6.94
		MAMP	200	Minimum	0.03	0.14	0.00	1.45	0.10	2.44
				Maximum	11.77	43.00	13.40	22.10	16.70	97.60
				Count			67	Ü		

Criteria	JORC Code Explanation	Commentary
Data aggregation methods	In reporting Exploration     Results, weighting     averaging techniques,     maximum and/or minimum     grade truncations (eg.     cutting of high grades) and     cut-off grades are usually     material and should be     stated.	Mineralization intervals intersected by drilling was aggregated by weighted average length.
Data aggregation methods	Where aggregate intercepts incorporate short lengths of high grade results and longer lengths of low grade results, the procedure used for such aggregation should be stated and some typical examples of such aggregations should be shown in detail.	Intercept limits was guided by lithological interpretations during core-logging.
	The assumptions used for any reporting of metal equivalent values should be clearly stated.	Metal equivalents were not reported.
Relationship between mineralisation widths and intercept lengths	These relationships are particularly important in the reporting of Exploration Results.	Intercepts were produced at 45° average angle which isn't the best condition, but it's considered acceptable for mineral resource estimate purpose.
	If the geometry of the mineralisation with respect to the drill hole angle is known, its nature should be reported.	In general terms, the geological unit contacts are sub-vertical, and the holes are dipping 60°.

## 11th February 2020

# INDEPENDENT TECHNICAL REPORT ON EXPLORATION AND MINERAL RESOURCE ESTIMATE

Criteria	JORC Code Explanation	Commentary
	If it is not known and only the down-hole lengths are reported, there should be a clear statement to this effect (eg. 'downhole length, true width not known').	Intercepts were produced at 45° average angle.



Criteria	JORC Code Explanation	Commentary
Balanced reporting	Where comprehensive reporting of all Exploration Results is not practicable, representative reporting of both low and high grades and/or widths should be practiced to avoid misleading reporting of Exploration Results.	The drilling databases are highly organized with drilling Intercepts and it's grade x length reports are properly stored and readily available within on the drillhole database.
Other substantive exploration data	Other exploration data, if meaningful and material, should be reported including (but not limited to): geological observations; geophysical survey results; geochemical survey results; bulk samples - size and method of treatment; metallurgical test results; bulk density, groundwater, geotechnical and rock characteristics; potential deleterious or contaminating substances	<ul> <li>One historical trench exists on the tenement, cut perpendicular to the meta-carbonatite. According to Aguia, this trench was dug over 10 years ago by Santa Elina while prospecting for gold in the area. Within the trench Aguia sampled three vertical channels. Within each channel, two samples were collected from bottom to top. The P2O5 results from these samples vary from 24.10% to 28.80%.</li> <li>Aguia made use of data from an airborne geophysical survey completed by CPRM, using rectified imagery for Total Magnetic Field (TMF), signal amplitude of TMF, First Derivative of the TMF, Uranium Concentration and Total Count of Gamma spectrometry. The magnetic anomalies identified in the airborne survey assisted in delineating areas of interest and led to Aguia completing a ground-based magnetic survey over the entire northern tenement area in March, 2012. The survey was carried out by AFC Geofisica, Ltda. from Porto Alegre, Brazil. The survey comprised 104 line kilometers oriented northsouth. Survey lines and control lines were spaced at 25m and 100m apart respectively.</li> </ul>

Criteria	JORC Code Explanation	Commentary
Further work	<ul> <li>The nature and scale of planned further work (eg. tests for lateral extensions or depth extensions or large-scale step-out drilling).</li> <li>Diagrams clearly highlighting the areas of possible extensions, including the main geological interpretations and future drilling areas, provided this information is not commercially sensitive.</li> </ul>	Millcreek considers the exploration data collected by Aguia to be of sufficient quality to support mineral resource evaluation.

TRÊS ESTRADAS PHOSPHATE PROJECT – AGUIA RESOURCES LTD.

## **Section 3 Estimation and reporting of Mineral Resources**

(criteria listed in the first group, and where relevant in the second group, apply also to this group)

Criteria	JORC Code Explanation	Commentary						
Database integrity	Measures taken to ensure that data has not been corrupted by, for example, transcription or keying errors, between its initial collection	• The database used for mineral resource evaluation includes 139 core holes (20,509.5m) and 244 RC holes (7,800m) for the Tres Estradas deposit (table below). The database was provided to Millcreek in a digital format and represents the Tres Estradas Project exploration dataset as of August 8, 2017.						
	and its use for Mineral Resource				Cumulative	Assay	7	
	estimation purposes.		Drilling	Count	Meters	Intervals		
			Core Holes	139	20,509.5	16,046	1	
			RC Holes	244	7,800.0	7,800	1	
			Total	383	28,309.5	23,846		
Site Visits	<ul> <li>Data validation procedures used.</li> <li>Comment on any site visits undertaken by the Competent Person and the outcome of those visits.</li> </ul>	<ul> <li>in collar, surve</li> <li>Millcreek has the database</li> <li>The first site v</li> </ul>	y and interval dat completed a thor to be sufficient for visit took place be	ta tables. rough review ar or resource mod etween March 1	erlapping data, or	e drilling datab h 19, 2016. Mill	ase and found	
If no site visits have been undertaken indicate why this is the case.		01369), who a Disclosure for and 9, 2017, o property since	are considered Q Mineral Projects during the most re	ualified Person . Mr. Kerr madecent drilling precent visit, an	s (QPs) under the e a second site vis ogram. No materia d the QPs conside	NI 43-101 Star it to the project al work has bee	ndards of on March 8 on done on the	
Geological interpretation	Confidence in (or conversely, the uncertainty of) the geological interpretation of the mineral deposit.	using GEMST sections spac vertical sectio 2,400m and e	M software. Moded at 50m intervals on together with the	leling was cons als. Three-dime tie lines. Minera n of 370m belov	of the Três Estrada structed by develop ensional shells wer alization has an ap w surface. Confide	oing a series of e developed by proximate strik	vertical vertical tinking the e length of	

Criteria	JORC Code Explanation	Comme	Commentary							
	<ul> <li>Nature of the data used and of any assumptions made.</li> </ul>		<ul> <li>The outer mineralized envelopes were modeled into wireframe solids using a 3.00% P2O5 cut- off grade.</li> </ul>							
	<ul> <li>The effect, if any, of alternative interpretations on Mineral Resource estimation.</li> </ul>		Modeling was constructed by developing a series of interpreted vertical sections spaced at 50m intervals.							
	<ul> <li>The use of geology in guiding and controlling Mineral Resource estimation. The factors affecting continuity both of grade and geology.</li> </ul>			ecognizes five min able below:	eralized, lith	nologic d	omains and nine non-mineralized domains			
		Тур	oology	Domain	Average Ordinary Kriging Density	Block Model Code	Description			
			ED	CBTSAP	1.60	120	Saprolite of Carbonatite			
			MINERALIZED	WMCBT	2.80	110	Weathered Carbonatite			
			₽.	MCBT	2.85	100	Meta-Carbonatite			
			l ÿ	AMPSAP	1.65	220	Saprolite of Amphibolite			
			Σ	MAMP	2.87	200	Amphibolite			
				AMPSAP- WASTE	1.77	22	Saprolite of Amphibolite Waste			
				WMAMP-WASTE	2.83	21	Weathered Amphibolite Waste			
				MAMP-WASTE	2.91	20	Amphibolite Waste			
			쁜	W-SAP	1.81	32	Saprolite Waste (Meta-Syenite, Gneiss)			
			WASTE	W-WEATH	2.59	31	Weathered Waste (Meta-Syenite, Gneiss)			
			>	W-ROCK	2.68	30	Fresh Rock Waste (Meta-Syenite, Gneiss)			
				CBTSAP-WASTE	1.63	42	Saprolite of Carbonatite Waste			
				WMCBT-WASTE	2.76	41	Weathered Carbonatite Waste			
				MCBT-WASTE	2.80	40	Meta-Carbonatite Waste			
			rentiate	d by weathering int	to three don	nains: sa	tite and the amphibolite. Metacarbonatite is prolite, weathered carbonatite, and fresh domains: saprolite and fresh amphibolite.			

Criteria	JORC Code Explanation	Commentary
Dimensions	The extent and variability of the Mineral Resource expressed as length (along strike or otherwise), plan width, and depth below surface to the upper and lower limits of the Mineral Resource.	Three-dimensional shells were developed by linking the vertical sections together with tie lines. Mineralization has an approximate strike length of 2,400m and extends to a depth of 370m below surface. Mineralized zones range in thickness from 5m to 100m.
Estimation and modelling techniques	The nature and appropriateness of the estimation technique(s) applied and key assumptions, including treatment of extreme grade values, domaining, interpolation parameters, maximum distance of extrapolation from data points.	<ul> <li>All assays were composited to 1.0m lengths. A high-grade limit was identified for each mineral domain and shows 9% P2O5 was selected as the high-grade limit. Therefore, in the grade estimation process of P2O5, when the composite grade reaches 9% or more the size of search ellipsoids reduces to half of its original size.</li> <li>Three estimation passes were used with progressively relaxed search ellipsoids and data requirements based on the Variography:</li> <li>Pass 1: Blocks estimated in the first pass using half the distance of variogram range and based on composites from a minimum of three boreholes;</li> <li>Pass 2: Blocks estimated in the first two passes within the full range of the variogram and based on composites from a minimum of two boreholes; and</li> <li>Pass 3: All remaining blocks within the wireframe limits in an unconfined search not classified in the first two estimation passes.</li> </ul>
	The availability of check estimates, previous estimates and/or mine production records and whether the Mineral Resource estimate takes appropriate account of such data.	No checks with previous estimates or mine production records has been made.
	<ul> <li>The assumptions made regarding recovery of by-products.</li> </ul>	No estimation of recovery factors has been made.
	<ul> <li>Estimation of deleterious elements or other non-grade variables of economic significance (e.g. sulphur for acid mine drainage characterisation).</li> </ul>	The estimation for the six oxide variables (P2O5, CaO, Al2O3, Fe2O3, MgO, and SiO2) and specific gravity were done using ordinary kriging interpolation for all the domains: MCBT, WMCBT, MAMP, CBTSAP and AMPSAP.
	<ul> <li>In the case of block model interpolation, the block size in relation to the average sample</li> </ul>	The block dimensions were defined as 12m x 6m x 10m, and drilling grid dimensions can be considered as 25m x 50m x 1m. Millcreek considers block sizes appropriate for mineral

Criteria	JORC Code Explanation	Commentary
	spacing and the search employed.	resource estimates.
	<ul> <li>Any assumptions behind modelling of selective mining units.</li> </ul>	None made.
	<ul> <li>Any assumptions about correlation between variables.</li> </ul>	No assumptions were made by Millcreek regarding the correlation between variables
	Description of how the geological interpretation was used to control the resource estimates.	<ul> <li>Aguia performed a series of variograms and variogram maps in GEMS mining software to model the spatial continuity of the six oxides (P2O5, CaO, Al2O3, Fe2O3, MgO, and SiO2) and for specific gravity of MCBT and MAMP.Grade estimations were made using ordinary kriging interpolation for all of the mineralized domains</li> </ul>
Estimation and modelling techniques (cont.)	Discussion of basis for using or not using grade cutting or capping.	<ul> <li>Under supervision of Millcreek, Aguia conducted a top-cut analysis. Through visual inspection of the gradual changes of the mean values, a high-grade limit was identified for each mineral domain. 9% P2O5 was selected as the high-grade limit. Therefore, in the grade estimation process of P2O5, when the composite grade reaches 9% or more the size of search ellipsoids reduces to half of its original size.</li> </ul>
	The process of validation, the checking process used, the comparison of model data to drillhole data, and use of reconciliation data if available.	<ul> <li>Millcreek has conducted an audit of the block model prepared by Aguia and of the resources estimated from the model. Millcreek loaded the Tres Estradas block model into the Maptek VulcanR software system, a geology and mine planning software that competes directly with GEMS. The Millcreek audit and validation of the Tres Estradas block model consisted of the following steps:</li> <li>1. Visual Validation: The drill hole composited drilling data was loaded into Vulcan software to compare the grade estimation block/drill hole grade relationships in cross section view. A visual inspection of vertical cross sections spaced at 50m spacing along the strike of the mineralization showed strong correlation between drill hole assays and composited values in the model.</li> <li>2. Statistical Validation: Two types of statistical validations were carried out: general statistical comparisons and statistical structures: General statistics and comparison of histograms</li> <li>3. Spatial Validation (Swath plots): The block model was evaluated using a series of swath plots. A swath plot is a graphical display of the grade distribution derived from a series of bands, or swaths, generated as sections through the deposit.</li> </ul>

Criteria	JORC Code Explanation	Commentary
		4. Specific Gravity (SG) Model Validation: The SG composited data was used to create a krigged model that represents the variability of SG in the deposit.
Moisture	Whether the tonnages are estimated on a dry basis or with natural moisture, and the method of determination of the moisture content.	Sample weighting and assay analysis were performed on dry basis.
Cut-off parameters	The basis of the adopted cut-off grade(s) or quality parameters applied.	Mineral resources are reported within a conceptual pit shell at a cutoff grade of 3% P2O5.
Mining factors or assumptions.	Assumptions made regarding possible mining methods, minimum mining dimensions and internal (or, if applicable, external) mining dilution. It may not always be possible to make assumptions regarding mining methods and parameters when estimating Mineral Resources. may not always be rigorous. Where this is the case, this should be reported with an explanation of the basis of the mining assumptions made.	<ul> <li>Using the Lerchs-Grossman algorithm, Millcreek has developed a mineable pit shell using the above parameters. The pit shell captures the resources estimated in the block model that have reasonable prospects for economic extraction.</li> <li>The pit optimization results are used solely for the purpose of testing the "reasonable prospects for economic extraction" and do not represent an attempt to estimate mineral reserves, simply what portion of the resource is considered 'mineable'. Further work has been performed to propose the portion of the 'mineable' resource that is economically optimized.</li> </ul>

Criteria	JORC Code Explanation	Commentary
Metallurgical factors or assumptions.	The basis for assumptions or predictions regarding metallurgical amenability. It may not always be possible to make assumptions regarding metallurgical treatment processes and parameters when reporting Mineral Resources may not always be rigorous. Where this is the case, this should be reported with an explanation of the basis of the metallurgical assumptions made.	The pit optimization also considers the recovery of calcite as a by-product to mining and processing of the meta-carbonatite. Calcite recovery through column flotation is further addressed in subsequent sections of the report.
Environmental factors or assumptions	Assumptions made regarding possible waste and process residue disposal options. It is always necessary as part of the process of determining reasonable prospects for eventual economic extraction to consider the potential environmental impacts of the mining and processing operation. While at this stage the determination of potential environmental impacts, particularly for a greenfields project, may not always be well advanced, the status of early consideration of these potential environmental impacts should be reported. Where these aspects have not been considered this should be reported with an explanation of the environmental assumptions made.	<ul> <li>The environmental impact and permitting review relies on work completed by Golder Associates in 2015, 2016 and 2017. Golder Associates has been instrumental in collecting and analysing environmental field data to develop the necessary regulatory material submitted to the Rio Grande do Sul's Government.</li> <li>A comprehensive Environmental and Social Impact Assessment (EIA / RIMA), that meets national and international standards, was undertaken in 2015 and 2016 by Golder Associates based on over 14 months of field data collection and subsequent interpretation.</li> <li>The EIA/RIMA was submitted to State Government Agency (FEPAM) in October 7th, 2016. Aguia produced an updated version of the EIA / RIMA in September 1st, 2017, which is currently under FEPAM analysis.</li> </ul>

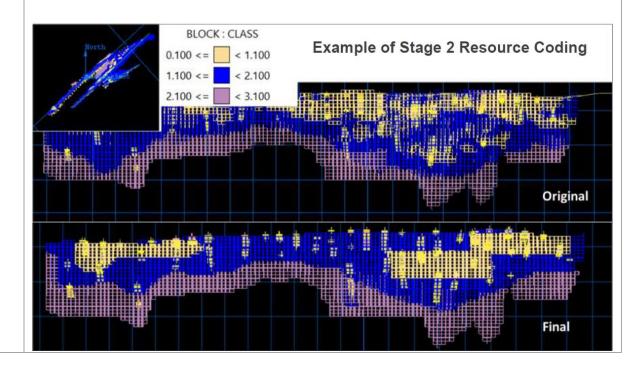
Criteria	JORC Code Explanation	Commentary
Bulk density	<ul> <li>Whether assumed or determined. If assumed, the basis for the assumptions. If determined, the method used, whether wet or dry, the frequency of the measurements, the nature, size and representativeness of the samples.</li> <li>The bulk density for bulk material</li> </ul>	<ul> <li>During the first drilling campaign in 2011, the specific gravity of 48 core samples were measured by SGS Geosol using a standard weight in water and weight in air methodology.</li> <li>Uncut core segments of approximately 15 to 20 centimeter lengths were wrapped in PVC film and submerged in water. Aguia took over this testing with all subsequent drilling following the</li> </ul>
	must have been measured by methods that adequately account for void spaces (vugs, porosity, etc), moisture and differences between rock and alteration zones within the deposit.	same procedures used by SGS Geolsol. To date, 4,216 specific gravity measurements have been determined for Três Estradas.
	<ul> <li>Discuss assumptions for bulk density estimates used in the evaluation process of the different materials.</li> </ul>	Density values were estimated on block model by ordinary kriging interpolation for each mineralization domain separately.
	•	•

TRÊS ESTRADAS PHOSPHATE PROJECT - AGUIA RESOURCES LTD.

#### Classification

- The basis for the classification of the Mineral Resources into varying confidence categories.
- Whether appropriate account has been taken of all relevant factors.
   i.e. relative confidence in tonnage/grade computations, confidence in continuity of geology and metal values, quality, quantity and distribution of the data.
- Whether the result appropriately reflects the Competent Person(s)' view of the deposit.

- The resource classification involved a two-stage process.
- Stage 1: Relevant mathematical parameters were saved in the block model and the blocks. These variables are: Interpolation pass; Distance of the closest sample from the block; Average distance of samples used in estimating any; Number of drill holes used for estimating any;The kriging variance of grade estimation.
- Stage 2: The above variables were used as supporting mathematical variables for finalization of the resource classification process. At this stage, the resource blocks
- were coded manually.
- The two-stage process of classifying resources follows a 'best practices' approach allowing the QP to ensure that unreasonable conditions of: 1) measured blocks and inferred category blocks occurring side-by-side and 2) the measured and indicated blocks are not dominated by blocks with low sample support.



Criteria	JORC Code Explanation	n	Comm	entary						
Classification (cont.)	Audited Mineral Resource Estimate Table*, Três Estradas Phosphate Project, Millcreek Mining Group, September 8, 2017									
	Resource	Domain	Volume	Tonnage	Density	<b>5.0</b> 0/		P <sub>2</sub> O <sub>5</sub> as	CaO as	
	Classification	A140 A D	(m <sup>3</sup> X 1000)			P <sub>2</sub> O <sub>5</sub> %	CaO%	Apatite (%)	Calcite (%)	
		AMSAP	36	55 796		6.63		15.70		
	Maggurad	CBTSAP	491 602	1,686		10.18 4.24	18.20 34.07	24.11 10.03		
	Measured	WMCBT MCBT	11,619	33,004	<b>.</b>			9.12		
		MAMP	227	655			19.09	8.81		
	Total Mea		12,975	36,196			33.59	9.50		
	Total mod	AMSAP	400	653				11.85		
		CBTSAP	2,330	3,834	1.66		16.24	21.82		
	Indicated	WMCBT	370	1,026	2.78	4.38		10.39	61.71	
		MCBT	13,000	36,984	2.85	3.67	35.08	8.69	62.62	
		MAMP	1,571	4,517	2.88	3.98	19.63	9.43	35.04	
	Total Indi	cated	17,671	47,014	2.74	4.18	31.72	9.91	56.63	
	Total Meas Indicated Re		30,646	83,210	2.77	4.11	32.53	9.73	58.07	
	manual da No	CBTSAP	27	45		5.41	20.17	12.82		
	la farra d	WMCBT	16	45				9.32		
	Inferred	MCBT	7,034	20,247	2.88	3.65	34.72	8.64	61.98	
		MAMP	528	1,508	2.87	3.89	19.21	9.22	34.30	
	Total Infe	rred	7,605	21,845	2.88	3.67	33.62	8.69	60.01	
	* Mineral resources are n relative accuracy of the e							•		
Audits or reviews	The results of any aud of Mineral Resource e		ws • No a	additional au	udits were	performe	ed.			

Criteria	JORC Code Explanation	Commentary
Discussion of relative accuracy/ confidence	<ul> <li>Where appropriate a statement of the relative accuracy and/or confidence in the Mineral Resource estimate using an approach or procedure deemed appropriate by the Competent Person. For example, the application of statistical or geostatistical procedures to quantify the relative accuracy of the resource within stated confidence limits, or, if such an approach is not deemed appropriate, a qualitative discussion of the factors which could affect the relative accuracy and confidence of the estimate.</li> <li>The statement should specify whether it relates to global or local estimates, and, if local, state the relevant tonnages or volumes, which should be relevant to technical and economic evaluation. Documentation should include assumptions made and the</li> </ul>	<ul> <li>The Geology QP is not aware of or perceives any environmental, permitting, legal, title, taxation, socio-economic, marketing, political, or other relevant factors having any material impact on the resource estimates other than what has already been discussed in this report.</li> <li>The accuracy of resource and reserve estimates is, in part, a function of the quality and quantity of available data and of engineering and geological interpretation and judgment. Given the data available at the time this report was prepared, the estimates presented herein are considered reasonable. However, they should be accepted with the understanding that additional data and analysis available subsequent to the date of the estimates may necessitate revision. These revisions may be material. There is no guarantee that all or any part of the estimated resources or reserves will be recoverable.</li> </ul>
	<ul> <li>procedures used.</li> <li>These statements of relative accuracy and confidence of the estimate should be compared with production data, where available</li> </ul>	No production data comparation was performed.

TRÊS ESTRADAS PHOSPHATE PROJECT – AGUIA RESOURCES LTD.

## TRES ESTRADAS PROJET - AGUIA RESOURCES - RESERVES UPDATE

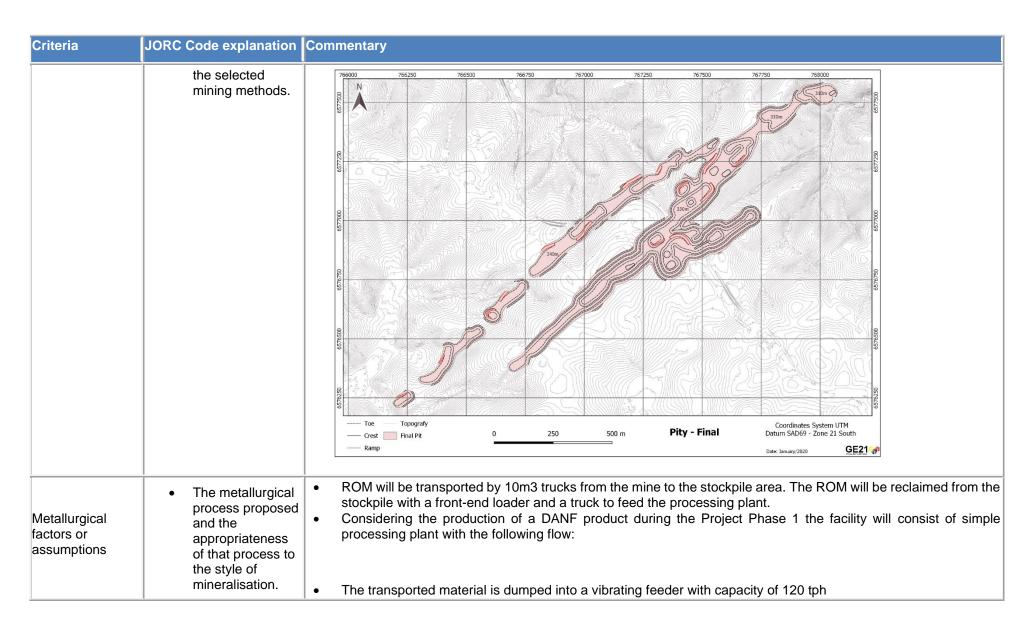
### **Section 4 Estimation and Reporting of Ore Reserves**

Criteria	JORC Code explanation	Commentary
Mineral Resource estimate for conversion to Ore Reserves	Description of the Mineral Resource estimate used as a basis for the conversion to an Ore Reserve.     Clear statement as to whether the Mineral Resources are reported additional to, or inclusive of, the Ore Reserves.	GE21 received from Aguia Resources the Resource database certified by the Millcreek Mining Group. GE21 performed the import and validated the database information. For this Scoping Study, GE21 is not responsible for the estimation and certification of the Mineral Resource.
Site visits	<ul> <li>Comment on any site visits undertaken by the Competent Person and the outcome of those visits.</li> <li>If no site visits have been undertaken indicate why this</li> </ul>	The Competent Persons, Competent Persons, Porfirio Cabaleiro Rodriguez, and Bernardo Horta Cerqueira Viana undertaken a site visit on December 2019, during three days, when was possible to check fields works, and local infrastructure

Criteria	JORC Code explanation	Commentary
	is the case.	
Study status	The type and level of study undertaken to enable Mineral Resources to be converted to Ore Reserves.  The Code requires that a study to at least Pre-Feasibility Study level has been undertaken to convert Mineral Resources to Ore Reserves. Such studies will have been carried out and will have determined a mine plan that is technically achievable and economically viable, and that material Modifying Factors have been considered.	<ul> <li>A scoping study comprising mining studies, pit optimisation, fleet sizing and mining Capex and Opex was developed, considering AACE Class 5 cost level</li> <li>The Scoping Study referred to in this report is based on low-level technical and economic assessments, and is insufficient to support estimation of Ore Reserves or to provide assurance of an economic development case at this stage, or to provide certainty that the conclusions of the Scoping Study will be realised</li> </ul>
Cut-off parameters	The basis of the cut-off grade(s) or quality	3% P2O5 based on BFS report: Três Estradas Phosphate Project, Rio Grande do Sul, Brazil

Value
llar) 2.85
72.0
43.2
•
model
model
98
2
Value
12
6
10
34
95
Value
3
2.32
2.32
4.81
3.34
арас

Criteria	JORC Code explanation	Commenta	ary					
	geotechnical parameters (eg pit slopes, stope		Lithotype	Face angle (º)	Bench width (m)	Bench height (m)	Inter-ramp general slope (°)	
	sizes, etc), grade control and pre-		Soil/Saprolite	45	7.2	15	34	
	production drilling.		Others	75	13.5	30	55	
	The major assumptions made and Mineral Resource model used for pit and stope optimisation  (if appropriate)	• The f	following below the	operational design	ı parameters.			
	(if appropriate).  • The mining		Descripti	on	Units		Value	
	dilution factors		Two Lane Ram	p Width	m		10	
	used.  • The mining		Ramp Gra	de	%		10	
	recovery factors		Bench Face	Angle	Degrees		45	
	used.		Pit Slop	Э	Degrees		34	
	Any minimum mining widths		Final Wall Bend	h Height	т		10	
	used.		Berm Wid	lth	т		5	
	<ul> <li>The manner in which Inferred Mineral Resources are utilised in mining studies and the sensitivity of the outcome to their inclusion.</li> <li>The infrastructure requirements of</li> </ul>	• The f	final pit design is pr	esented below		,		



Criteria	JORC Code explanation	Commentary
	<ul> <li>Whether the metallurgical process is well-tested technology or novel in nature.</li> <li>The nature, amount and representativenes s of metallurgical test work undertaken, the nature of the metallurgical domaining applied and the corresponding metallurgical recovery factors applied.</li> <li>Any assumptions or allowances made for deleterious elements.</li> <li>The existence of any bulk sample or pilot scale test work and the degree to which such samples are considered representative of the orebody as a whole.</li> </ul>	Crushing circuit – Consisting of a primary impact crusher, hopper, and conveyance to mills Milling circuit – Consisting of 4 hammer mills in parallel, hoppers and conveyance to the warehouse  Crushing circuit – Consisting of 4 hammer mills in parallel, hoppers and conveyance to the warehouse

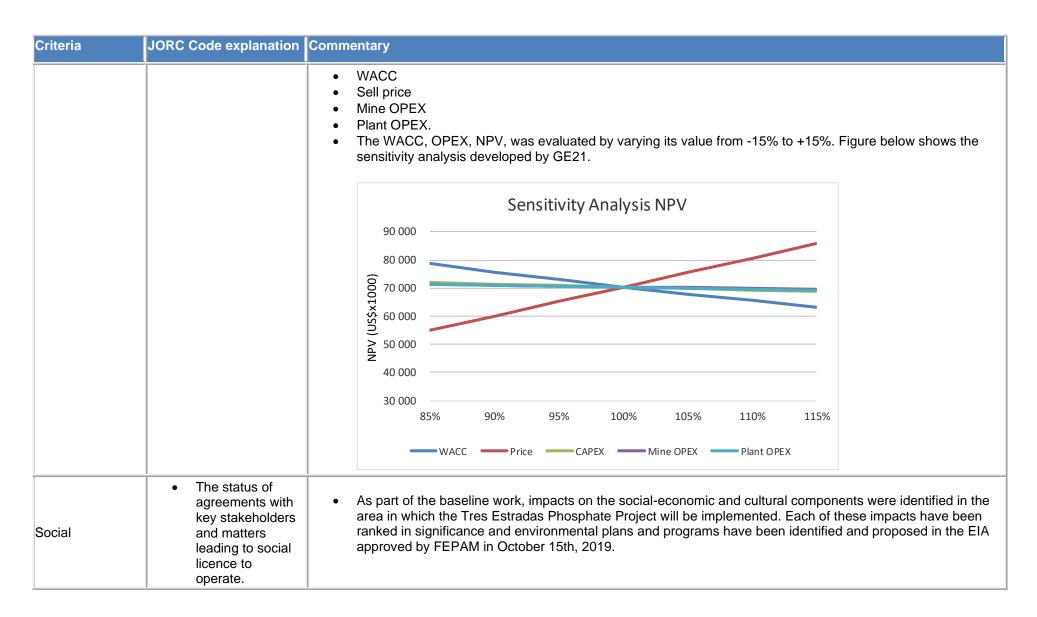
Criteria	JORC Code explanation	Commentary
	For minerals that are defined by a specification, has the ore reserve estimation been based on the appropriate mineralogy to meet the specifications?	
Environmental	The status of studies of potential environmental impacts of the mining and processing operation. Details of waste rock characterisation and the consideration of potential sites, status of design options considered and, where applicable, the status of approvals for process residue storage and waste dumps	A comprehensive Environmental and Social Impact Assessment (EIA/RIMA), that meets national and international standards, was undertaken in 2015 and 2016 by Golder Associates based on over 14 months of field data collection and subsequent interpretation. The EIA/RIMA was submitted to State Government Agency (FEPAM) in October/2016. Aguia produced an updated version of the EIA / RIMA in September/2017. FEPAM requested additional information regarding the EIA/RIMA in October/2018, Abril/2019 and July/2019, which were respectively answered by Aguia in December/2018, May/2019 and August/2019. The Public consultation for the Três Estradas Phosphate Project held in Lavras do Sul in March 20th ,2019. The EIA/RIMA was approved with the Preliminary License (LP) grating by FEPAM in October 15th, 2019.  Currently Aguia is developing works aiming to obtain the Installation Permit (LI), which provides the necessary authorisation to initiate construction and start developing the mine site. The LI is granted by fulfillment of the LP conditions, approval of the mine development plan (PAE) by the National Mining Agency and it demonstrates economic feasibility and approval of an environmental control plan called the Basic Environmental Plan (PBA). The PBA outlines compensatory measures and pollution control plans, which have been defined in the LP.

Criteria	JORC Code explanation	Commentary		
	should be reported.			
Infrastructure	The existence of appropriate infrastructure: availability of land for plant development, power, water, transportation (particularly for bulk commodities), labour, accommodation; or the ease with which the infrastructure can be provided, or accessed.	<ul> <li>The project site has good road access to within 9 km, and municipa (27km) to Lavras do Sul city which will provide as well as house em region has several other mines, and a well-established local coal in contractors are available to support the operations, as needed. Wat property, and line power is available from transmission line 9 km aw links the mine to Porto Alegre (the capital city of the state) as well a west of the Rio Grande do Sul (RS) state.</li> <li>The terrain at the project site is reasonably level and has been show competent foundations for the process plant, mine infrastructure, was a support to the process plant, mine infrastructure, was a support to the process plant.</li> </ul>	ployees and provide basic dustry, so equipment venc ter will be impounded from way. A system of well-main s to the markets in the nor wn by geotechnical analys	s services. The lors and a river at the tained roads th, east and is to provide
Costs	<ul> <li>The derivation of, or assumptions made, regarding projected capital costs in the study.</li> <li>The methodology used to estimate operating costs.</li> <li>Allowances made for the content of deleterious elements.</li> </ul>	The ROM (Run of Mine) loaded, transported by trucks and discharge ROM at an average feed rate of 120 tons per hour. A mining fleet we possible mining Capex an Opex.  In the first 3 years the mining equipaments will be rental, after 3 years.  CAPEX and OPEX information were estimated based on similar profession. The table below presents the mining costs.  Summarized Project CAPEX  Item  Mine Equipaments (year 3)  Infrastructure (buildings, security facilities, power),	vas dimensioned to allow of ars the equipaments will over	estimate wn.

Criteria	JORC Code explanation	Commentary		
	The source of		Processing Plant	1.88
	exchange rates		Environmental and permits	0.26
	used in the study.  • Derivation of		Others	2.43
	transportation		Contingency(9%)	0.85
	charges.		Total	10.57
	<ul> <li>The basis for forecasting or source of treatment and refining charges, penalties for failure to meet specification, etc.</li> <li>The allowances made for royalties payable, both Government and private.</li> </ul>		Project OPEX  Item  Mine (Loading and transportation) AUD\$/t mined  Plant – AUD\$/t ROM  Sales Costs	Value 2.32 4.81 3.34
Revenue factors	The derivation of, or assumptions made regarding revenue factors including head grade, metal or commodity price(s) exchange rates, transportation and treatment charges, penalties, net	<ul> <li>Exchang</li> </ul>	m prices and exchange rate assumptions adopted in the Sco e rate :AUD\$1.00 =R\$ 2.85 are AUD\$70/t conc 9.5%P2O5	ping Study for Mineable Resource are:

Criteria	JORC Code explanation	Commentary
	smelter returns, etc.  • The derivation of assumptions made of metal or commodity price(s), for the principal metals, minerals and coproducts.	
Market assessment	The demand, supply and stock situation for the particular commodity, consumption trends and factors likely to affect supply and demand into the future.  A customer and competitor analysis along with the identification of likely market windows for the product.  Price and volume forecasts and the basis for these forecasts.	<ul> <li>Phosphate is the primary nutrient for agriculture and a fundamental ingredient in many fertilizer products. Brazil has evolved into one of the world's major exporters of food, and that position looks to strengthen given the projected increases in world population, in meat consumption by the growing middle-class, and in the use of biofuels. There is no local phosphate producer in the RS state which is currently 100% reliant on phosphate imports.</li> <li>Aguia intends to use its logistical competitive position to capture a market share in the RS state by suppling initially 50 ktpy and reaching a production rate of approximately 300 ktpy of DANF product from year 4 to year 18 of the Três Estradas Phosphate Project – Phase I.</li> <li>Lab results confirm that the DANF product it's suitability to meet customer's product specifications. Currently specific agronomic trials are in course to define the agronomic efficiency regarding distinct crops and types of soil.</li> <li>The Selling prices was based on the similar projects.</li> </ul>

Criteria	JORC Code explanation	Commentary
	For industrial minerals the	
	customer	
	specification,	
	testing and	
	acceptance	
	requirements	
	prior to a supply	
	contract.	



Criteria	JORC Code explanation	Commentary
Other	<ul> <li>To the extent relevant, the impact of the following on the project and/or on the estimation and classification of the Ore Reserves:</li> <li>Any identified material naturally occurring risks.</li> <li>The status of material legal agreements and marketing arrangements.</li> <li>The status of governmental agreements and approvals critical to the viability of the project, such as mineral tenement status, and government and statutory approvals. There must be reasonable grounds to expect that all necessary Government approvals will be received within</li> </ul>	<ul> <li>There are no known naturally occurring risks to which the project would be subject that have been identified. The region is seismically stabled and not known to be subject to usually inclement weather. Any identified material naturally occurring risks.</li> <li>Aguia holds 100% interest in the three mineral rights permits covering the Tres Estradas Phosphate Project.</li> <li>Aguia has not yet begun the process of land acquisition.</li> <li>Aguia is currently in the phase of requirement for Installation Permit (LI). According to Brazilian law the LI is granted under the fulfillment of the LP conditions, approval of the mine development plan (PAE) by the National Mining Agency and it demonstrates economic feasibility and approval of an environmental control plan called the Basic Environmental Plan (PBA).</li> </ul>

Criteria JC	ORC Code explanation	Commentary
	the timeframes anticipated in the Pre-Feasibility or Feasibility study. Highlight and discuss the materiality of any unresolved matter that is dependent on a third party on which extraction of the reserve is contingent.	

Criteria	JORC Code explanation	Commentary									
Classification	any).	The Scopir is insufficie	nt to suppor s stage, or to	t estimation provide co	n of Ore R ertainty the Block dime	eserves or at the cond entions 12	to provide lusions of the x6x10 (m)	assurance ne Scopin	e of an eco	nomic de	
		Inf	0.04	5.3	20.0	5.4	28.9	0.5	12.0	0.5	6.6
		Total ROM	5.1	8.79	15.94	5.17	32.77	0.50	18.15	0.82	6.17
		Waste	2.5								
		REM	0.49								
		Mineable Resource Phosphate Concen Mining costs :AUDS Dilution 2% and Re Final slope angle :	trated -AUD \$ 2.32 /t min ecovery 98%	\$ 43.20 ed, proces			·				·

Criteria	JORC Code explanation	Commentary
		The Competent Person for the estimate is Guilherme Gomides Ferreira, BSc. (MEng), MAIG, an employee of GE21
Audits or reviews	The results of any audits or reviews of Ore Reserve estimates.	The Scoping Study have been independently reviewed by  Porfírio Cabaleiro Rodriguez – Mining Engineer MAIG of GE21 Mining Consulting and Bernardo H. C. Viana – Geologist MAIG of GE21 Mining Consulting
Discussion of relative accuracy/ confidence	Where     appropriate a     statement of the     relative accuracy	The Scoping Study referred to in this report is based on low-level technical and economic assessments, and is insufficient to support estimation of Ore Reserves or to provide assurance of an economic development case at this stage, or to provide certainty that the conclusions of the Scoping Study will be realized.

Criteria	JORC Code explanation	Commentary
	and confidence	
	level in the Ore	
	Reserve estimate	
	using an	
	approach or	
	procedure	
	deemed	
	appropriate by the	
	Competent	
	Person. For	
	example, the application of	
	statistical or	
	geostatistical	
	procedures to	
	quantify the	
	relative accuracy	
	of the reserve	
	within stated	
	confidence limits,	
	or, if such an	
	approach is not	
	deemed	
	appropriate, a	
	qualitative	
	discussion of the	
	factors which	
	could affect the	
	relative accuracy	
	and confidence of	
	the estimate.	
	The statement	
	should specify	
	whether it relates	
	to global or local	

Criteria	JORC Code explanation	Commentary
	estimates, and, if	
	local, state the	
	relevant	
	tonnages, which	
	should be	
	relevant to	
	technical and	
	economic	
	evaluation.	
	Documentation	
	should include	
	assumptions	
	made and the	
	procedures used.	
	Accuracy and	
	confidence	
	discussions	
	should extend to	
	specific	
	discussions of	
	any applied	
	Modifying Factors	
	that may have a	
	material impact	
	on Ore Reserve	
	viability, or for which there are	
	remaining areas	
	of uncertainty at	
	the current study	
	stage.	
	It is recognised  that this may not	
	that this may not	
	be possible or	
	appropriate in all	1

Criteria	JORC Code explanation	Commentary
	circumstances.	
	These statements	
	of relative	
	accuracy and	
	confidence of the	
	estimate should	
	be compared with	
	production data,	
	where available.	